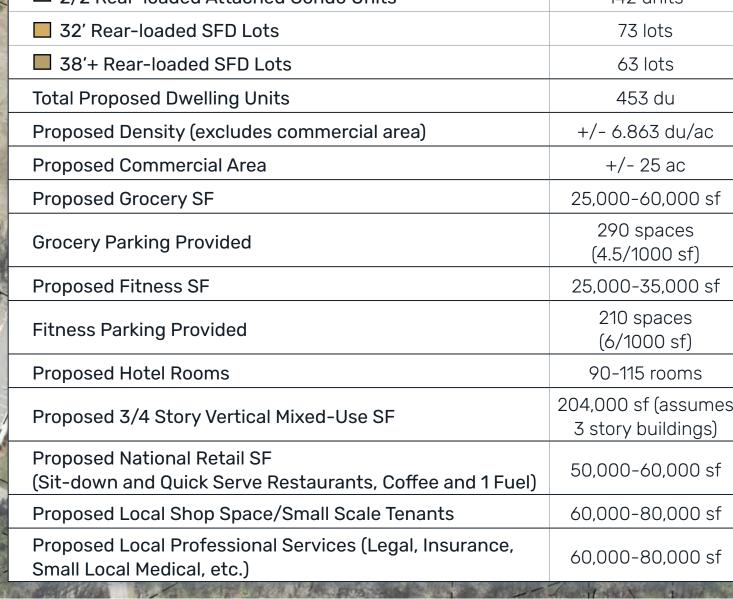


-CARRINGTON DR



McAdams

PREPARED FOR: ALLIANCE GROUP



NOTES

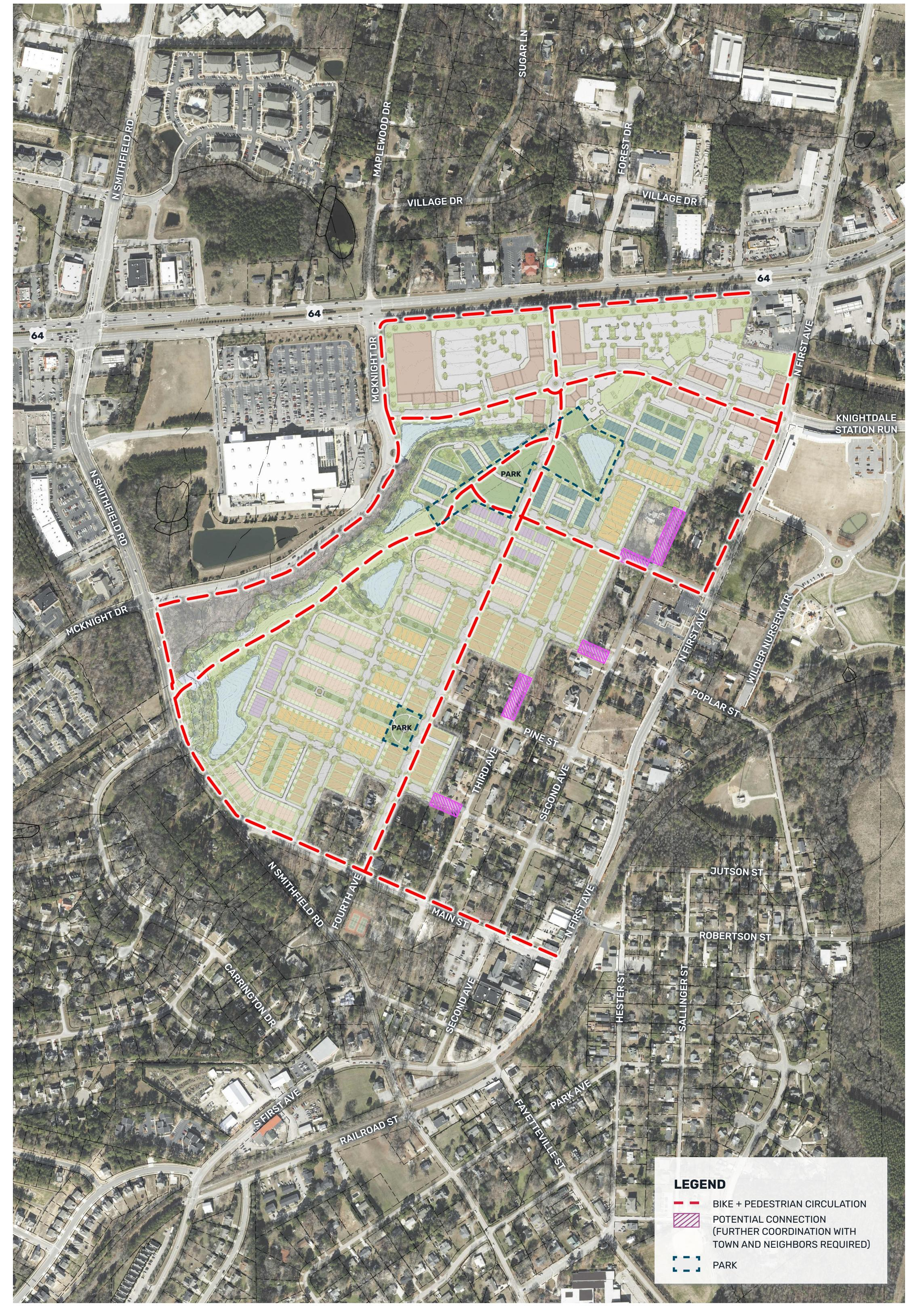
- 1. Concept layout is for planning purposes only and is subject to verification of all assumptions shown.
- 2. All basefile information taken from GIS subject to change unless otherwise stated.
- 3. On site information including site area, boundaries, density, open space and tree conservation calculations are subject to change unless surveyed boundary explicitly referenced on plans.
- 4. A Traffic Impact Analysis (TIA) may be required in order to determine any required roadway improvements.5. All assumptions shown herein are in accordance with current UDO standards as of the date shown on plan. Changes to UDO standards, or jurisdictional text changes after that date may impact plan.
- 6. Sewer analysis needed to understand improvements required.
- 7. Storm drainage analysis required to verify storm drainage requirements and improvements.
- 8. Site to be rezoned in accordance with jurisdictional standards and schedules.
- 9. Tree Conservation/preservation/canopy coverage areas shown without reference to a standard tree survey.

10. Additional underground stormwater management required in commercial pod.



AGN-21002 05. 31. 2022

01






DOWNTOWN NORTH AT KNIGHTDALE STATION DOWNTOWN STREETSCAPES




















DOWNTOWN NORTH AT KNIGHTDALE STATION DESTINATION RETAIL




















DOWNTOWN NORTH AT KNIGHTDALE STATION OLD DOWNTOWN OPTIONS






















DOWNTOWN NORTH AT KNIGHTDALE STATION STATEMENT OPTIONS





















DOWNTOWN NORTH AT KNIGHTDALE STATION HOUSING OPTIONS






















DOWNTOWN NORTH AT KNIGHTDALE STATION LINEAR PARKS AND TRAILS



















DOWNTOWN NORTH AT KNIGHTDALE STATION PUBLIC ART

















DOWNTOWN NORTH AT KNIGHTDALE STATION SITE SIGNAGE



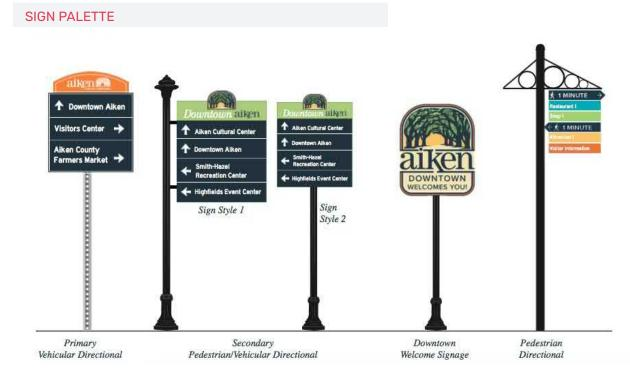
















DOWNTOWN NORTH AT KNIGHTDALE STATION STREET SECTIONS + ROUNDABOUTS

