

ZMA-1-20

PUD MASTER PLAN

1st Submittal: 06.22.2020 2nd Submittal: 07.30.2020 Land Use Review Board Meeting: 09.14.2020

The Lofts at Knightdale Station

Knightdale, North Carolina 27545

0.38 AC (6.52%)

FINAL SITE / LANDSCAPE DESIGN WITHIN/AROUND DUKE ENERGY EASEMENT TO BE APPROVED BY DUKE FINAL STREET TREE PLANTINGS ALONG U.S. HIGHWAY/KNIGHTDALE BLVD. TO BE

PROPOSED SITE DATA:

RIGHT OF WAY DEDICATION: GROSS SITE ACREAGE:

NET SITE ACREAGE:

RESIDENTIAL UNITS

DENSITY (DU/AC):

PARKING SETBACKS:

DRIVE AISLE: 10' MINIMUM

322,173 SF/7.396 AC ADJACENT TO UR-12 ALONG EASTERN PROPERTY LINE: 10' TYPE A KNIGHTDALE STATION RUN: 10' TYPE A BUFFER PROPOSED PUBLIC STREET: 3' WIDE W/EVERGREEN SHRUBS

74 UNITS PARKING SPACE REQUIRED: 1 X 89 (1 BR & STUDIO) = 89 3.5 X 6.4 (RETAIL) = 195 DU / 5.832 AC = 33.44

BUILDING SETBACKS: PARKING SPACE PROPOSED: ON SITE: 5' MINIMUM 10' MINIMUM BUILDING II FRONT: 10' MAXIMUM OFFICE/RETAIL FRONT: 105' MAXIMUM

HWY 64/KNIGHTDALE BLVD: 20' MINIMUM ADJACENT TO NON RESIDENTIAL ALONG EASTERN PROPERTY LINE BICYCLE PARKING PROPOSED: 16 SPACES ADJACENT TO RESIDENTIAL ALONG EASTERN PROPERTY LINE

OPEN SPACE REQUIRED: 301 BEDROOMS X 290 = 89,290 SF PARKING SCREENING ALONG 64 WILL BE CONSISTENT WITH PROPOSED FRONTAGI 50% DEDUCTION = 44,645 SF TOTAL OS REQUIRED = 44,645 SF / 0.92 AC OPEN SPACE PROPOSED TOTAL PROVIDED: 26,830 SF / 0.62 AC BICYCLE PARKING REQUIRED: 1 PER 20 VEHICLE PARKING SPACES PASSIVE OPEN SPACE: OS 1 - US 64 FRONTAGE 3,964 SF TOTAL REQUIRED: 16 SPACES

OPEN SPACE CALCULATION:

OS 3 - SKY LOUNGE 1,050 SF 7,614 SF / 0.17 AC TOTAL OPEN SPACE PROVIDED: 34,444 SF / 0.79 AC

* ALL UNITES ARE WITHIN 1/4 MILE FROM KNIGHTDALE STATION PARK

5.83 AC (GROSS SITE) X 10% = 0.58 AC TREE COVER REQUIRED:

> ADDITIONAL USE STANDARDS FOR MULTIFAMILY DWELLINGS (UDO § 3.3.U) - THE DEVELOPMENT SHALL MEET THE FOLLOWING STANDARDS. U. DWELLING-MULTIFAMILY - 4 UNIT/BLDG. OR LESS & DWELLING - MULTIFAMILY MORE THAN 4 1. MUST BE LOCATED IN A GROWTH ACTIVITY CENTER OR PRIORITY INVESTMENT AREA AROUND ACTIVITY CENTERS AS D `DESIGNATED IN THE KNIGHTDALENEXT 2035 COMPREHENSIVE PLAN. 2. MUST CONTAIN A MIXTURE OF USES, INCLUDING BUT NOT LIMITED TO OFFICE, RETAIL, OR

SERVICES WITH RETAIL AND SERVICES ON THE GROUND LEVEL AND OFFICES AND RESIDENCES 3. THE ROOF OR ROOF STRUCTURES ARE FLAT, OR HAVE A COMBINATION OF ROOF TYPES WHICH GIVE A PREDOMINANTLY FLAT APPEARANCE.

EXISTING SITE DATA: 7630 KNIGHTDALE BLVD PIN NUMBER: 1754-65-5899 DEED BOOK: DB 008139, PG 00672 **CURRENT ZONING:** ACREAGE: 322,173 SF/7.396 AC EXISTING USE: VACANT ALLUVIAL SOIL:

1754

LOWER NEUSE RIVER

FEMA MAP PANEL #:

WATERSHED:



Notes

- 1. ALL CONSTRUCTION SHALL BE IN ACCORDANCE WITH TOWN OF KNIGHTDALE AND/OR NCDOT STANDARDS.
- 2. THE CONTRACTOR SHALL CONDUCT THE WORK IN A SAFE MANNER AND WITH A MINIMUM AMOUNT OF INCONVENIENCE TO TRAFFIC. 3. PRIOR TO CONSTRUCTION BEGINNING, ALL SIGNAGE AND TRAFFIC CONTROL SHALL BE IN PLACE.
- 4. THE CONTRACTOR SHALL REPAIR ALL DAMAGED INFRASTRUCTURE IN THE RIGHT-OF-WAY AND RESTORE IT TO PREVIOUS OR BETTER CONDITION.
- 5. THE CONTRACTOR SHALL REPAIR ANY DAMAGES TO ADJACENT PROPERTIES AND RESTORE IT TO PREVIOUS OR BETTER CONDITION.
- 6. IF UNFORESEEN CONDITIONS DEVELOP DURING CONSTRUCTION, CONTACT THE TOWN OF KNIGHTDALE.
- ALL SURVEY INFORMATION PROVIDED TO JDAVIS ARCHITECTS BY BOHLER ENGINEERING NC, PLLC IN RALEIGH, NORTH CAROLINA IN DIGITAL FORMAT IN OCTOBER 2019, AND SUPPLEMENTAL INFORMATION WAS OBTAINED FROM WAKE COUNTY GIS IN OCTOBER 2019.
- WITHIN THE SIGHT TRIANGLES, NO OBSTRUCTION BETWEEN 2 FEET AND 8 FEET IN HEIGHT ABOVE THE CURB LINE ELEVATION SHALL BE LOCATED IN WHOLE OR PART. OBSTRUCTIONS
- INCLUDE BUT ARE NOT LIMITED TO ANY BERM, FOLIAGE, FENCE, WALL, SIGN, OR PARKED VEHICLE.
- 9. UNLESS NOTED, ACCESS ROUTE FOR EMERGENCY VEHICLES SHALL PROVIDE AN INSIDE TURNING RADIUS OF 28' MINIMUM.

- 11. TRASH AND CARDBOARD DUMPSTER(S) ENCLOSURE SHALL COMPATIBLE WITH MATERIAL AND/OR COLOR OF THE PRINCIPAL BUILDING.
- 10. ALL ABOVE-GROUND HVAC EQUIPMENT AND UTILITY DEVICES (TO INCLUDE, BUT NOT LIMITED TO TELEPHONE AND CABLE PEDESTALS; ELECTRICAL TRANSFORMERS; BACKFLOW-DEVICE HOTBOX; ETC) SHALL BE SCREENED FROM OFF-SITE VIEW BY EVERGREEN SHRUBS, FENCE OR WALL. HVAC AND OTHER EQUIPMENT PLACED ON ROOF DOES NOT NEED TO BE SCREENED
- 11. CONTRACTOR TO FIELD LOCATE AND VERIFY ALL EXISTING UTILITIES PRIOR TO CONSTRUCTION AND REPORT ANY DISCREPANCIES TO LANDSCAPE ARCHITECT PRIOR TO ANY
- CONSTRUCTION ACTIVITIES. CONTACT NC ONE AT 811 FOR FIELD LOCATION OF UNDERGROUND UTILITIES.
- 12. HANDICAP PARKING SPACE(S) AND HC ACCESS AISLE(S) SHALL BE NO GREATER THAN TWO PERCENT (2%) PITCH IN ANY DIRECTION(S) AS PER ADA STANDARDS. 13. PROVIDE SIGNAGE AND STRIPING OF HANDICAP SPACES AS PER ADA STANDARDS.
- 14. ALL RETAINING WALLS GREATER THAN 30" IN HEIGHT TO INCLUDE SAFETY RAIL OR FENCE.
- 15. WC ACCESS RAMPS WILL BE PROVIDED IN ACCORDANCE WITH TOWN OF KNIGHTDALE PUBLIC WORKS DEPARTMENT STANDARDS, PROWAG STANDARDS AND ADAAG SPECIFICATIONS
- 16. ALL RAMPS AND HANDRAILS SHALL BE CONFORM TO ANSI, NCSBC, AND ICC STANDARDS AND SPECIFICATIONS.

Sheet Index

10. UNLESS NOTED, ALL DIMENSIONS SHOWN ARE TO BACK OF CURB.

δ.					
S COVER	0	SCM & UTILITY PLAN	C-401	BUILDING ELEVATIONS	A3.03
BOUNDARY & TOPOGRAPHIC SURVEY	1	LANDSCAPE PLAN	LS1.1	BUILDING ELEVATIONS	A3.04
្ត្រី SITE PLAN	LS1.1	LIGHTING PLAN	1 OF 2	BUILDING ELEVATIONS	A3.05
EXHIBIT FOR DUKE ENERGY RIGHT OF WAY RESTRICTIONS	LS1.2	LIGHTING PLAN	2 OF 2		
OPEN SPACE DIAGRAM	LS2.1	BUILDING ELEVATIONS	A3.01		
WALL DETAILS & US HWY 64/KNIGHTDALE BLVD FRONTAGE EXHIBIT	LS3.1	BUILDING ELEVATIONS	A3.02		

Project Team

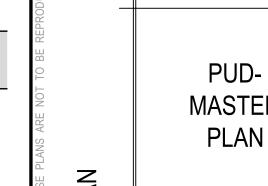
G&F Properties LLC, Edward J Gehrke II Wendell, NC 27591 919.632.0607 gehrkee@nationwide.com

DEVELOPER Brown Investment Properties 440 West Market Street Greensboro, NC 27401 336.379.8771 336.274.9305 (fax) chetbrown@bipinc.com

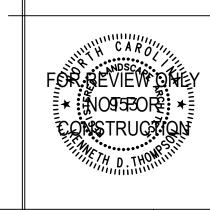
LANDSCAPE ARCHITECT JDavis Architects, PLLC 510 S. Wilmington Street Raleigh, North Carolina 27601 919.835.1500 919.835.1510 (fax) kent@jdavisarchitects.com

ARCHITECT JDavis Architects, PLLC 510 S. Wilmington Street Raleigh, North Carolina 27601 919.835.1500 919.835.1510 (fax) matta@jdavisarchitects.com

ENGINEER/SURVEYOR BOHLER Engineering NC, PLLC 4130 Parklake Ave- Suite 130 Raleigh, NC 27612 919.578.9000 wbone@bohlereng.com



PUD



PROJECT:	BIP-19048	DATE		
ISSUE:	Sketch Plan	12.04.2019		
	PUD Master Plan	06.22.2020		
VISIONS:	1st Review Comments	07.30.2020		
	Bulb Out Revisions	09.14.2020		
DRAWN BY:	SB			
HECKED BY:	кт			
CONTENT:	COVER			

2) AREAS COMPUTED BY COORDINATE METHOD. PROPERTY SHOWN HEREON IS SUBJECT TO ALL RIGHTS-OF-WAY,

EASEMENTS AND RESTRICTIONS OF RECORD. 4) ALL DISTANCES SHOWN ON SURVEY ARE HORIZONTAL GROUND

DISTANCES UNLESS OTHERWISE NOTED. RIGHTS-OF-WAY INFORMATION IS BASED ON DEEDS AND MAPS OF RECORD. NC GRID COORDINATES (NAD83) OBTAINED BY USING GPS, PRE THE NCVRS NETWORK.

BASIS OF BEARING SHOWN HEREON IS NC GRID (NAD 83 NSRS 2011). VERTICAL DATUM SHOWN HEREON IS NAVD88. THE PROPERTY SHOWN HEREON IS LOCATED IN FLOODZONE "ZONE X", AREA OF

MINIMAL FLOODING, PER FLOOD INSURANCE RATE MAP 3720175400J, PANEL 1754 EFFECTIVE DATE MARCH 2, 2006. 10) NO OBSERVED ENCROACHMENTS ARE THE TIME OF SURVEY.

11) THE PROPERTY SHOWN HEREON IS LOCATED OUTSIDE OF TOWN OF KNIGHTDALE LIMITS, PER WAKE COUNTY GIS.

12) THE ADJACENT PROPERTIES ARE LOCATED INSIDE OF TOWN OF KNIGHTDALE LIMITS, PER WAKE COUNTY GIS. 13) ENVIRONMENTAL SURVEY PRODUCED BY NOVA ENGINEERING AND ENVIRONMENTAL

14) NO WETLANDS, BUFFERS, OR WATERSHED PROTECTION DISTRICTS WERE OBSERVED AT THE TIME OF THE SURVEY.

METRO TITLE COMPANY COMMITMENT NUMBER: MET2019-01768 COMMITMENT DATE: DECEMBER 2, 2019 AT 8:00AM SCHEDULE B - SECTION II - EXCEPTIONS

INC., DATED NOVEMBER 13, 2019.

1. ANY DEFECT, LIEN, ENCUMBRANCE, ADVERSE CLAIM, OR OTHER MATTER THAT APPEARS FOR THE FIRST TIME IN THE PUBLIC RECORDS OR IS CREATED, ATTACHES, OR IS DISCLOSED BETWEEN THE COMMITMENT DATE AND THE DATE ON WHICH ALL OF THE SCHEDULE B, PART I-REQUIREMENTS ARE MET. NOT A SURVEY MATTER.

2. TAXES AND ASSESSMENTS FOR THE YEAR 2020 AND SUBSEQUENT YEARS, NOT YET DUE AND PAYABLE. NOT A SURVEY MATTER.

3. EASEMENTS, SETBACK LINES AND ANY OTHER MATTERS SHOWN ON PLAT RECORDED IN PLAT BOOK 1974, PAGE 401, WAKE COUNTY REGISTRY. AFFECTS SUBJECT PROPERTY. PLOTTED AND SHOWN ON THE SURVEY.

4. ELECTRIC POWER LINE RIGHT OF WAY EASEMENT TO WAKE ELECTRIC MEMBERSHIP CORPORATION RECORDED IN BOOK 2312, PAGE 103, WAKE COUNTY

5. CONSENT JUDGMENT FILED BY CAROLINA POWER & LIGHT COMPANY RECORDED

IN BOOK 2278, PAGE 621, WAKE COUNTY REGISTRY. AFFECTS SUBJECT PROPERTY. NOT A PLOTTABLE MATTER.

AFFECTS SUBJECT PROPERTY. PLOTTED AND SHOWN ON THE SURVEY.

6. EASEMENT(S) IN FAVOR OF CAROLINA POWER & LIGHT COMPANY AS RECORDED IN BOOK 2336, PAGE 472, WAKE COUNTY REGISTRY.

AFFECTS SUBJECT PROPERTY. PLOTTED AND SHOWN ON THE SURVEY. 7. CONSENT JUDGMENT FILED BY CAROLINA POWER & LIGHT COMPANY RECORDED

AFFECTS SUBJECT PROPERTY NOT A PLOTTABLE MATTER. 8. CONSENT JUDGMENT FILED BY CAROLINA POWER & LIGHT COMPANY RECORDED

IN BOOK 2299, PAGE 674, WAKE COUNTY REGISTRY. AFFECTS SUBJECT PROPERTY NOT A PLOTTABLE MATTER. 9. NO COVERAGE IS PROVIDED AS TO THE AMOUNT OF ACREAGE OR SQUARE

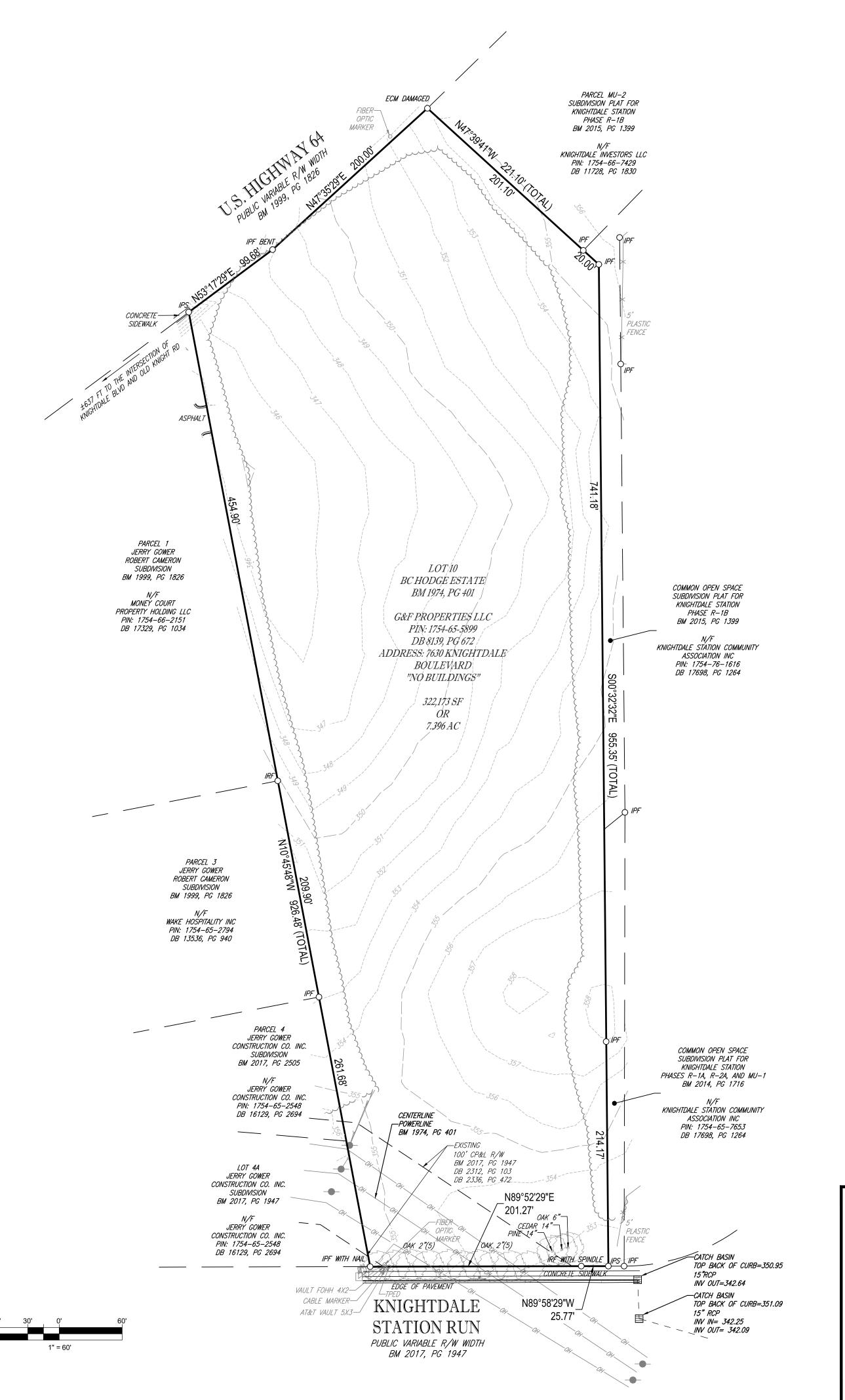
FOOTAGE OF THE LAND. BOUNDARY, SQUARE FOOTAGE, AND ACREAGE ARE SHOWN ON THE SURVEY.


10. ENCROACHMENTS, OVERLAPS, OVERHANGS, UNRECORDED EASEMENTS, VIOLATED RESTRICTIVE COVENANTS, DEFICIENCY IN QUANTITY OF GROUNDS, LACK OF ACCESS, VIOLATED BUILDING LOT LINES, OR ANY MATTERS WHICH WOULD BE DISCLOSED BY AN ACCURATE SURVEY AND INSPECTION OF THE LAND. THE ABOVE INFORMATION IS PLOTTED AND SHOWN ON THE SURVEY, AS PLOTTABLE AND APPLICABLE.

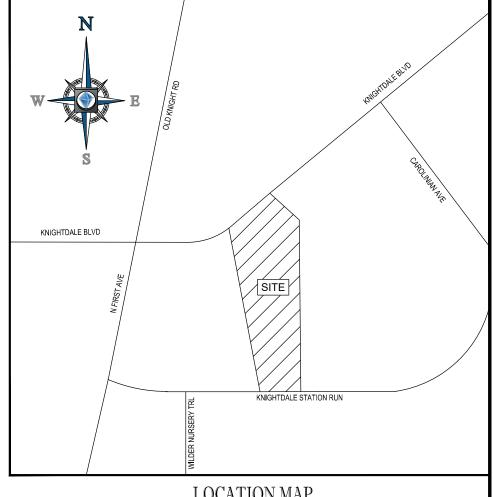
11. THIS POLICY SPECIFICALLY EXCLUDES ANY CLOSING PROTECTION SERVICES (COVERAGE OR INSURANCE) AS THEY APPLY TO THIS TRANSACTION. NOT A SURVEY MATTER.

LEGEND

— — <i>123</i> — —	EXISTING CONTOUR				
	LINE SURVEYED				
	LINE NOT SURVEYED				
^{wv} ⋈	WATER VALVE				
——————————————————————————————————————	OVERHEAD WIRES				
	GRATE TOP INLET				
	UTILITY POLE				
IPS	IRON PIPE SET				
IPF	IRON PIPE FOUND				
IRF	IRON REBAR FOUND				
ECM	EXISTING CONCRETE MONUMENT				
	SIGN				
X	FENCE				
=	AREA LIGHT				
	GUY WIRE				







LOCATION MAP NOT TO SCALE

REFERENCES:

BM 1974, PG 401 BM 1999, PG 1826 BM 2014, PG 1716 BM 2015, PG 1399 BM 2017, PG 1947 BM 2017, PG 2505 DB 8139, PG 672 DB 2312, PG 103 DB 2336, PG 472 DB 17329, PG 1034 DB 13536, PG 940 DB 16129, PG 2694 DB 11728, PG 1830 DB 15318, PG 648

SURVEYOR CERTIFICATION

I, THOMAS E. TEABO, PLS, HEREBY CERTIFY THAT THIS PLAT WAS DRAWN UNDER MY SUPERVISION FROM AN ACTUAL SURVEY MADE UNDER MY SUPERVISION, FROM DEED AND MAP REFERENCES AS NOTED ON SAID MAP; THAT THE BOUNDARIES NOT SURVEYED ARE CLEARLY INDICATED AS DRAWN FROM INFORMATION FROM DEED AND MAP REFERENCES AS NOTED ON SAID MAP.

THAT THE RATIO OF PRECISION OR POSITIONAL ACCURACY OF THE SURVEY AS CALCULATED IS 1: 10,000+, THAT THE BOUNDARIES NOT SURVEYED ARE SHOWN AS BROKEN LINES PLOTTED FROM INFORMATION OF RECORD; THAT THIS MAP WAS PREPARED IN ACCORDANCE WITH TITLE 21, CHAPTER 56, NCAC, AS AMENDED.

I HEREBY CERTIFY THAT THIS MAP WAS DRAWN UNDER MY SUPERVISION FROM AN ACTUAL GPS SURVEY MADE UNDER MY SUPERVISION AND THE FOLLOWING INFORMATION WAS USED

TO PERFORM THE SURVEY:

(1) CLASS OF SURVEY: "CLASS A"

POSITIONAL ACCURACY: 0.04' TYPE OF GPS FIELD PROCEDURE: REAL-TIME KINEMATIC NETWORKS-NCVRS

(4) DATES OF SURVEY: 10/14/19 DATUM/EPOCH: NAD 83 (2011) EPOCH 2010.00

(6) PUBLISHED/FIXED-CONTROL USE: NCVRS GEOID MODEL: 2012 (CONUS)

(8) COMBINED GRID FACTOR(S): 0.999906081

(9) UNITS: US SURVEY FEET

WITNESS MY ORIGINAL SIGNATURE, LICENSE NUMBER AND AND SEAL THIS 29TH DAY OF JULY A.D., 2020. PRELIMINARY - NOT FOR RECORDATION, SALES OR CONVEYANCES

SURVEYOR NC L-3920



D: G&F PROPERTIES, LLC, METRO TITLE COMPANY, COMMONWEALTH LAND TITLE INSURANCE COMPANY, BROWN INVESTMENT PROPERTIES, INC:

THIS IS TO CERTIFY THAT THIS MAP OR PLAT AND THE SURVEY ON WHICH IT IS BASED WERE MADE IN ACCORDANCE WITH THE 2016 MINIMUM STANDARD DETAIL REQUIREMENTS FOR ALTA/NSPS LAND TITLE SURVEYS, JOINTLY ESTABLISHED AND ADOPTED BY ALTA AND NSPS, AND INCLUDES ITEMS 1, 2, 3, 4, 8, 13 & 14, OF TABLE A THEREOF. THE FIELD WORK WAS

COMPLETED ON OCTOBER 14, 2019.

THOMAS E. TEABO, PLS

PERSON NOT LISTED IN CERTIFICATION, EITHER DIRECTLY OR INDIRECTLY.

NORTH CAROLINA PROFESSIONAL LAND SURVEYOR NO. L-3920 THIS CERTIFICATION IS MADE TO ONLY NAMED PARTIES FOR PURCHASE AND/OR MORTGAGE OF HEREIN DELINEATED PROPERTY BY THE NAMED PURCHASER. NO RESPONSIBILITY OR LIABILITY IS ASSUMED BY SURVEYOR FOR THE USE OF SURVEY FOR ANY OTHER PURPOSE INCLUDING, BUT NOT LIMITED TO, USE OF SURVEY AFFIDAVIT, RESALE OF PROPERTY, OR TO ANY OTHER

ALTA/NSPS LAND TITLE SURVEY PROPERTYOF

G & F PROPERTIES, LLC

PIN: 1754-65-5899 DB 8139, PG 672 TOWN OF KNIGHTDALE ST. MATTHEWS TOWNSHIP

	WAKE COUNTY, NORTH CAROLINA					
FILE NO. NSR192091		BO	HI	ER	SUIT RALEIGH, NORT 919.578.9000 -	LAKE AVENUE TE 130 H CAROLINA 27612 919.703.2665 FAX engineering.com
DATE		ENGINEERING NC, PLLC			NCBELS: P-1132	
07/29/2020	■ UPSTATE NEW YORK ■ BOSTON, MA ■ NEW YORK METRO ■ WARREN, NJ ■ PHILADELPHIA/SOUTHERN NJ ■ LEHIGH VALLEY, PA ■ SOUTHEASTERN PA ■ BALTIMORE, MD ■ SOUTHERN MARYLAND ■ NORTHERN VIRGINIA ■ WASHINGTON, DC ■ CENTRAL VIRGINIA ■ CHARLOTTE, NC ■ RALEIGH, NC					
FIELD DATE	CREW CHIEF	DRAWN	REVIEWED	APPROVED	SCALE	DWG. NO.
10/14/19	RJ	JT	TET	TET	1" = 60'	1 of 1

f. Duke Energy may exercise the right to cut "danger trees" outside the right-of-way limits as required to properly maintain and operate the transmission line. We hope this is useful information. If you have additional questions or plan any activity not mentioned above, please contact the Asset Protection right-of-way specialist for your area (see map).

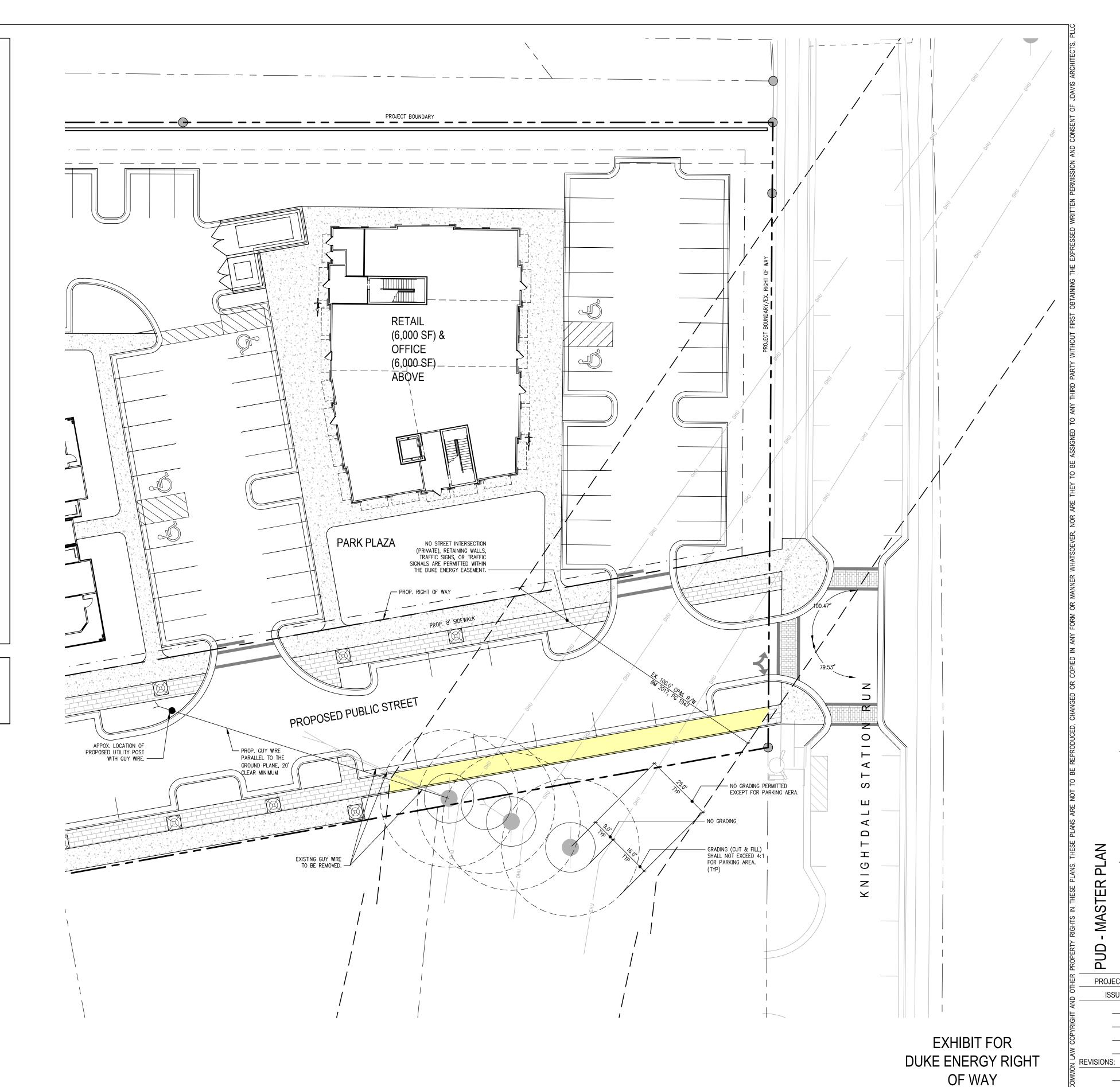
AUTHORIZED COPY

e. Vegetation that is not in compliance is subject to removal without notice.

SIDEWALK LOCATIONS AND DESIGN WITHIN AND AROUND DUKE ENERGY EASEMENT SHALL BE PROVIDED TO THE EXTENT PERMITTED

AND APPROVED BY DUKE

Duke Energy Proprietary Business Information



Station

<u>a</u>e (nightd arolina North vestment O Knight PUD-MASTER PLAN PROJECT: BIP-19048 ISSUE: Sketch Plan 12.04.2019 PUD - Master Plan 06.22.2020

> 1st Review Comments **Bulb Out Revisions**

CONTENT: EXIHIBIT FOR DUKE ENERGY

LS1.2

RIGHT OF WAY RESTRICTIONS

DRAWN BY: CHECKED BY:

RESTRICTIONS

Know what's **below**.

Call before you dig. SCALE: 1" = 20'

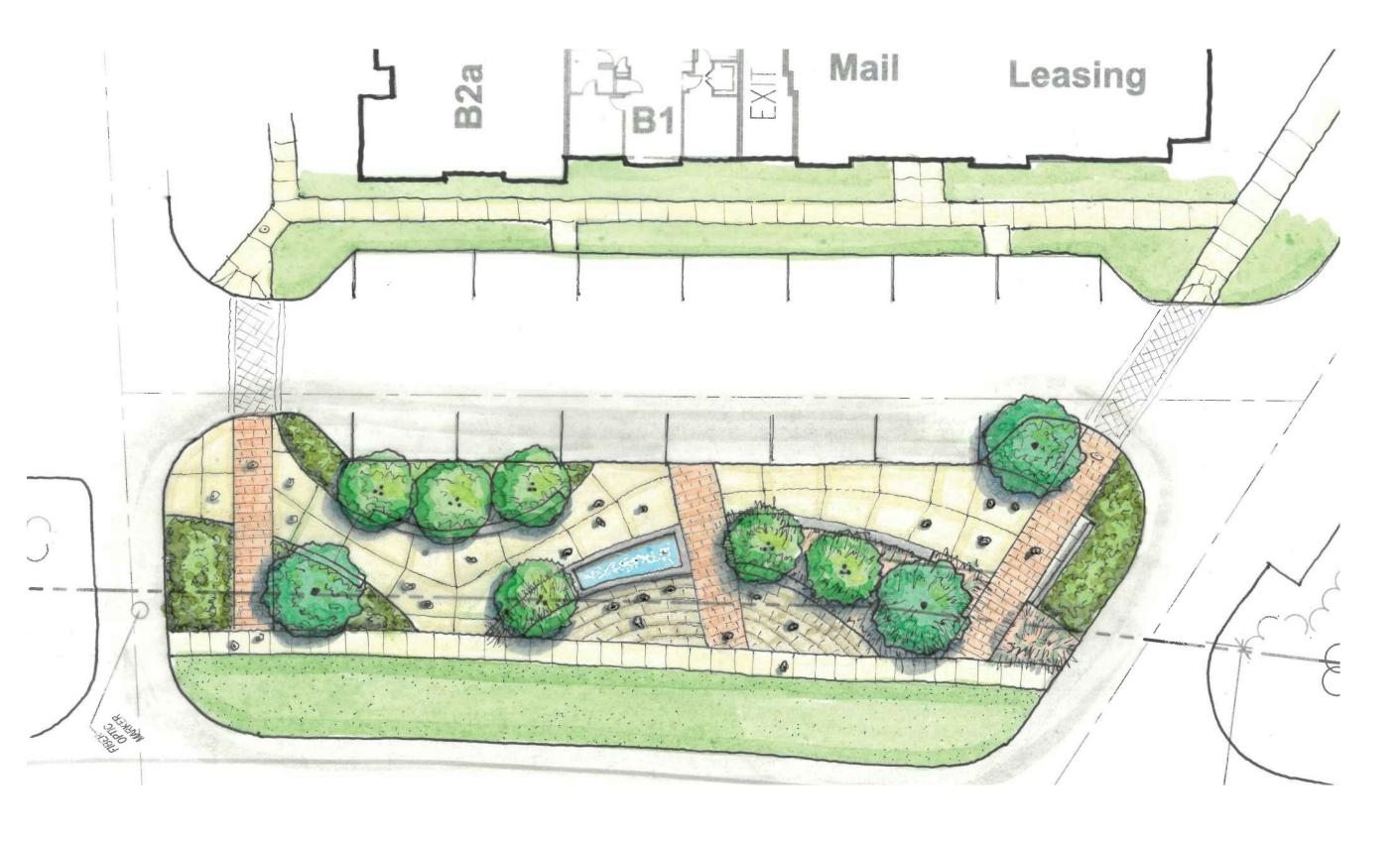
REVISIONS:

DRAWN BY: YM, SB CHECKED BY:

CONTENT: WALL DETAILS, US HWY 64/KNIGHTDALE BLVD. FRONTAGE EXHIBIT &

PARK PLAZA EXHIBIT





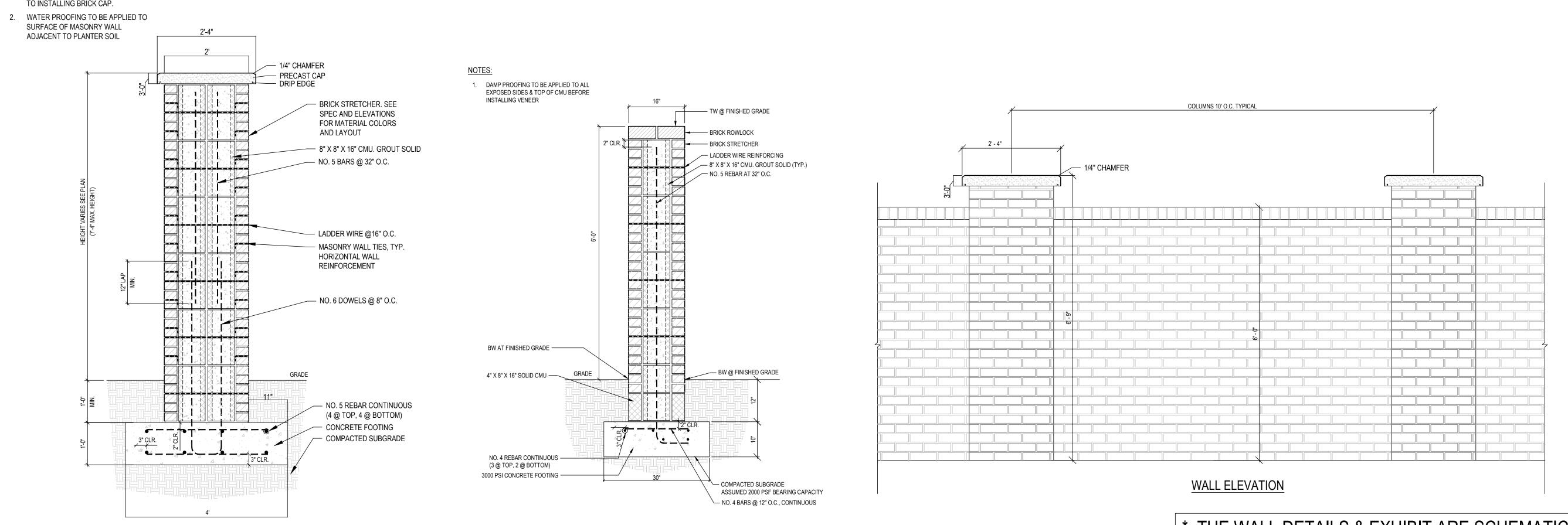
US HWY 64/KNIGHTDALE BOULEVARD FRONTAGE EXHIBIT SCALE: NTS

PARK PLAZA EXHIBIT AT OFFICE/RETAIL BUILDING SCALE: NTS

BRICK WALL SECTION

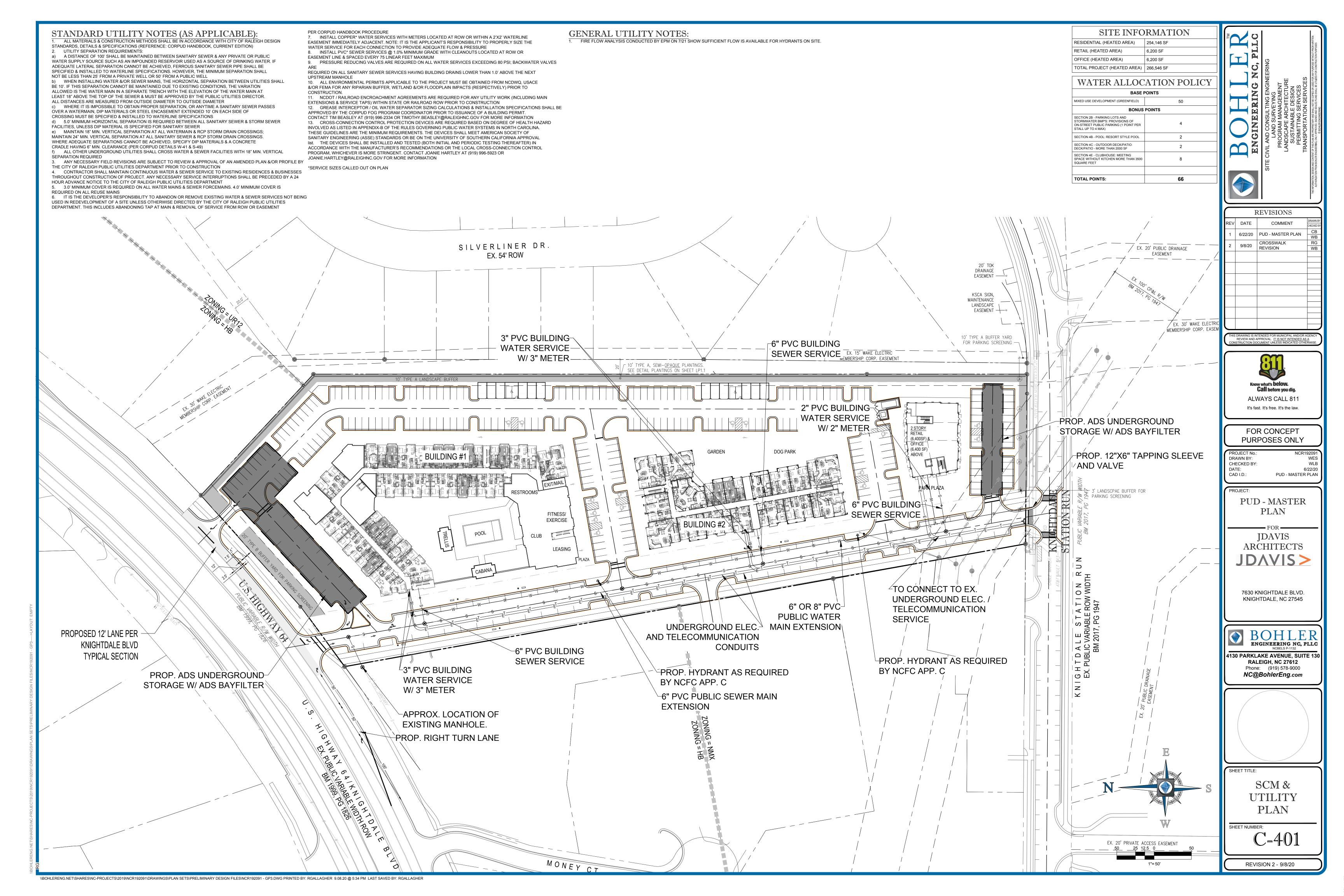
 DAMP PROOFING TO BE APPLIED TO
 ALL EXPOSED SIDES & TOP OF CMU
 BEFORE INSTALLING VENEER.
 ADDITIONAL DAMP PROOFING TO BE APPLIED TO TOP OF BRICK WALL PRIOR TO INSTALLING BRICK CAP.

BRICK COLUMN SECTION

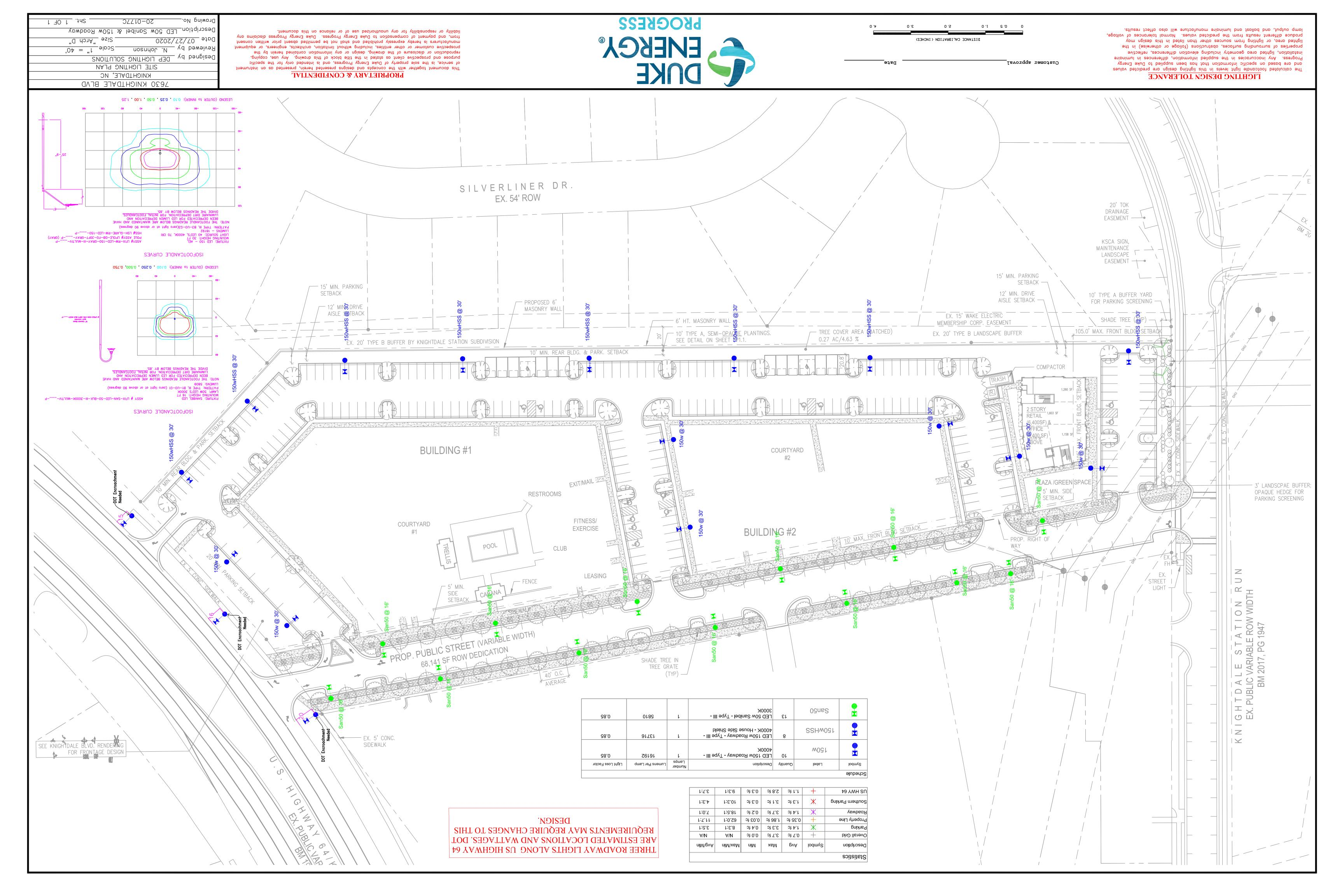


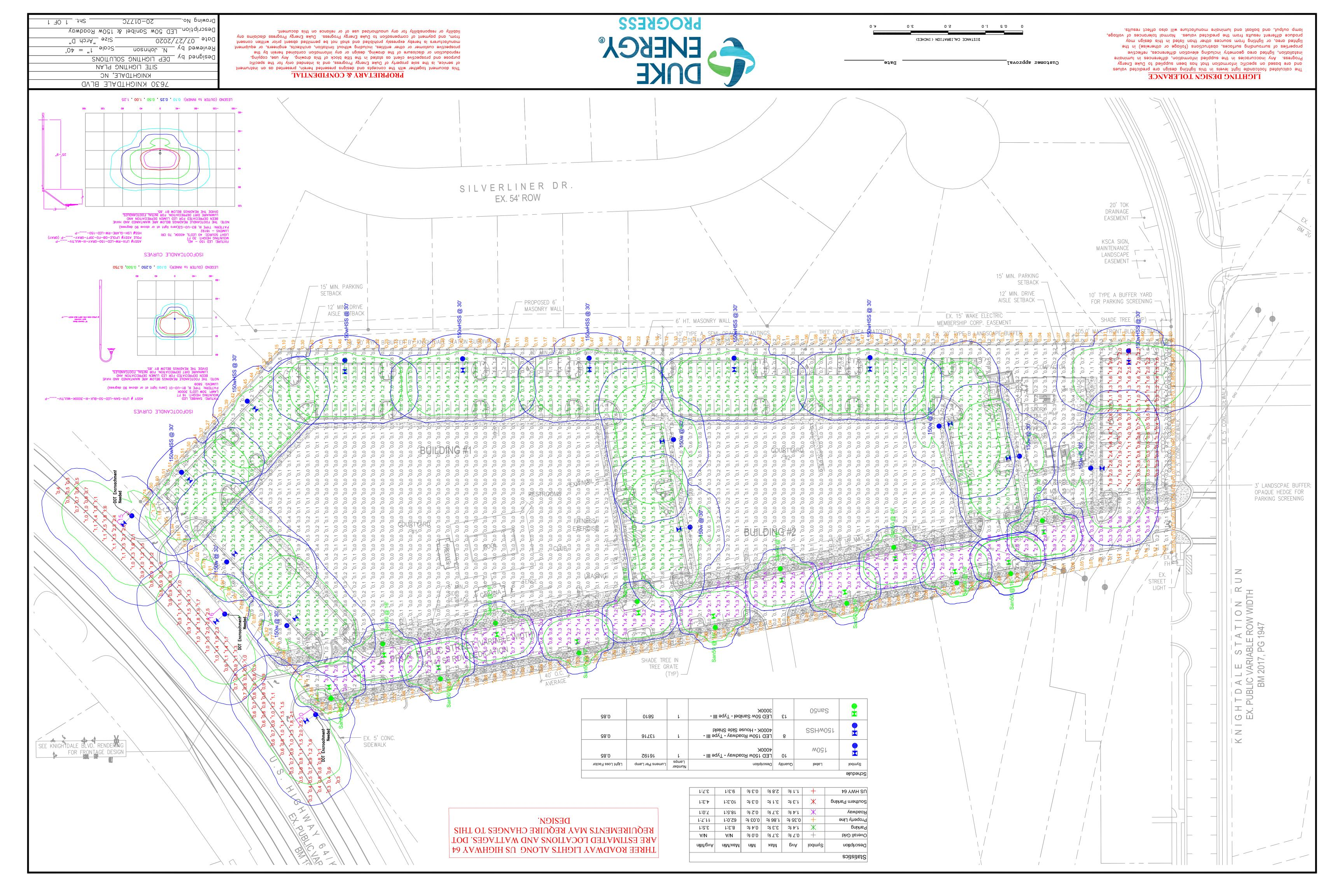
* THE WALL DETAILS & EXHIBIT ARE SCHEMATIC ONLY.

WALL DETAILS

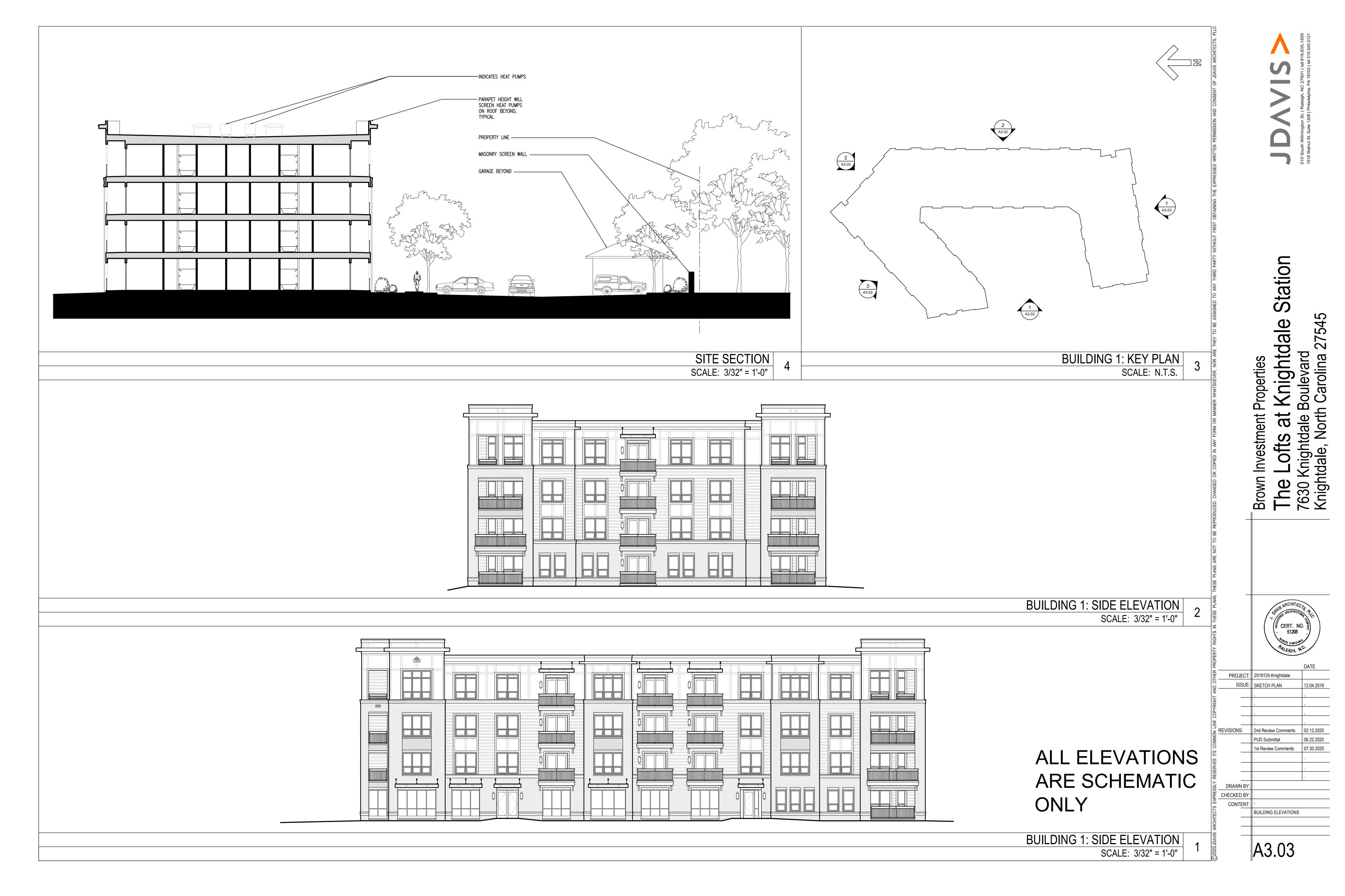


LP1.1









A3.04