

NOT TO SCALE



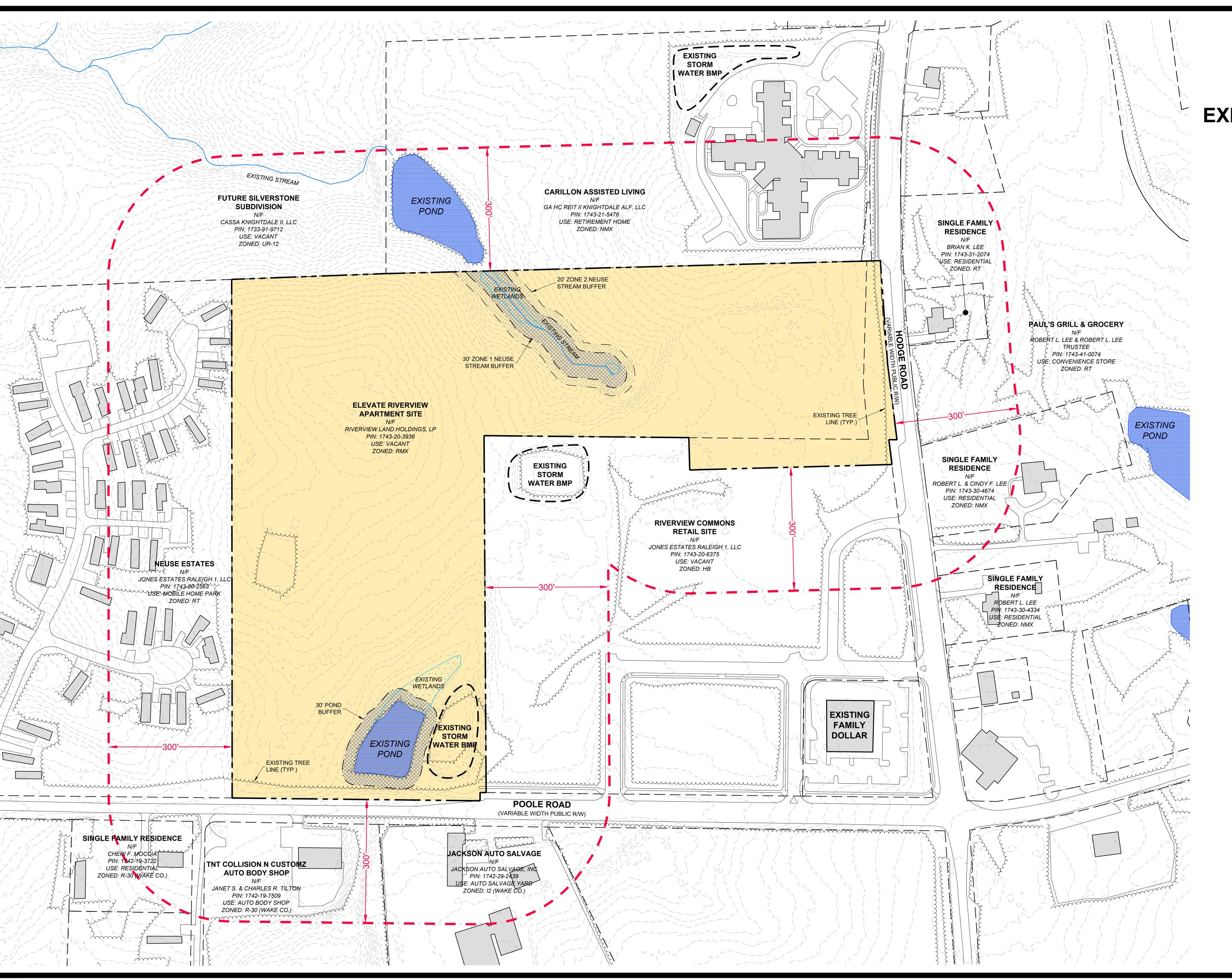
ELEVATE RIVERVIEW APARTMENTS

KNIGHTDALE, NORTH CAROLINA

VICINITY MAP

April 28, 2021





ELEVATE RIVERVIEW APARTMENTS

KNIGHTDALE, NORTH CAROLINA

EXISTING CONDITIONS EXHIBIT

April 28, 2021

SITE DATA

SITE AREA: ± 28.19 ACRES
CURRENT ZONING: RMX
PROPOSED ZONING: PUD
MAX DENSITY: NO MAXIMUM
BUILDING SETBACKS:
FRONT: 0'-MIN, 25' MAX
SIDE: 10'
REAR: N/A

PROPOSED APARTMENT BUILDINGS

(12) 1-BEDROOM UNITS & (12) 2-BEDROOM UNITS PER BUILDING
15 PROPOSED BUILDINGS = 360 PROPOSED UNITS (12.8 UNITS / Ac)
180 1-BEDROOM UNITS & 180 2-BEDROOM UNITS

PARKING REQUIREMENTS

MINIMUM PARKING = 1 SPACE / BEDROOM
MAXIMUM PARKING = 2 SPACES / UNIT
MINIMUM PARKING = 540 SPACES REQUIRED
MAXIMUM PARKING = 720 SPACES REQUIRED

555 PARKING SPACES PROVIDED (INCLUDES 19 H.C. SPACES) 30 GARAGE SPACES PROVIDED 585 TOTAL SPACES PROVIDED

BICYCLE PARKING REQUIRED

1 SPACE / 20 MOTORIZED SPACE

555 / 20 = 27.75 BICYCLE SPACES / 28 SPACES REQD.

BICYCLE PARKING PROVIDED

32 SPACES

TREE COVERAGE

SITE PERIMETER = ± 5,927 LF x 20' DEPTH = 118,540 SF / 2.72 Ac. TREE COVERAGE REQUIRED (9.7% OF SITE) 221,492 SF / 5.08 Ac. TREE COVERAGE PROVIDED (18.9% OF SITE)

OPEN SPACEPROPOSED DENSITY = 12.8 DU / Ac

PROXIMITY ZONE = OUTSIDE $\frac{1}{2}$ MILE PROPOSED BEDROOMS = 540 PROPOSED AMENITY REDUCTION = 25% (PROVIDING CLUBHOUSE WITH MIN. 1,500 SF & RESORT STYLE POOL WITH MIN. 2,500 SF SURFACE WATER AREA) 540 BEDROOMS x 580 SF @ +10 DENSITY > $\frac{1}{2}$ MILE PROXIMITY = 313,200 - 25% REDUCTION

= 234,900 SF / 5.39 Ac OPEN SPACE REQUIRED 117,450 SF MIN. ACTIVE OPEN SPACE 143,411 SF ACTIVE OPEN SPACE PROVIDED

292,599 SF PASSIVE OPEN SPACE PROVIDED 460,200 SF / 10.56 Ac. TOTAL OPEN SPACE PROVIDED



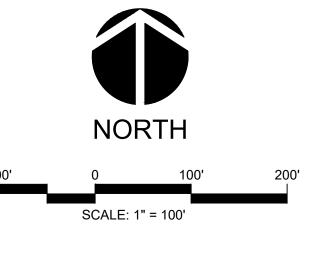
EXISTING POND



30' ZONE 1 NEUSE RIPARIAN BUFFER

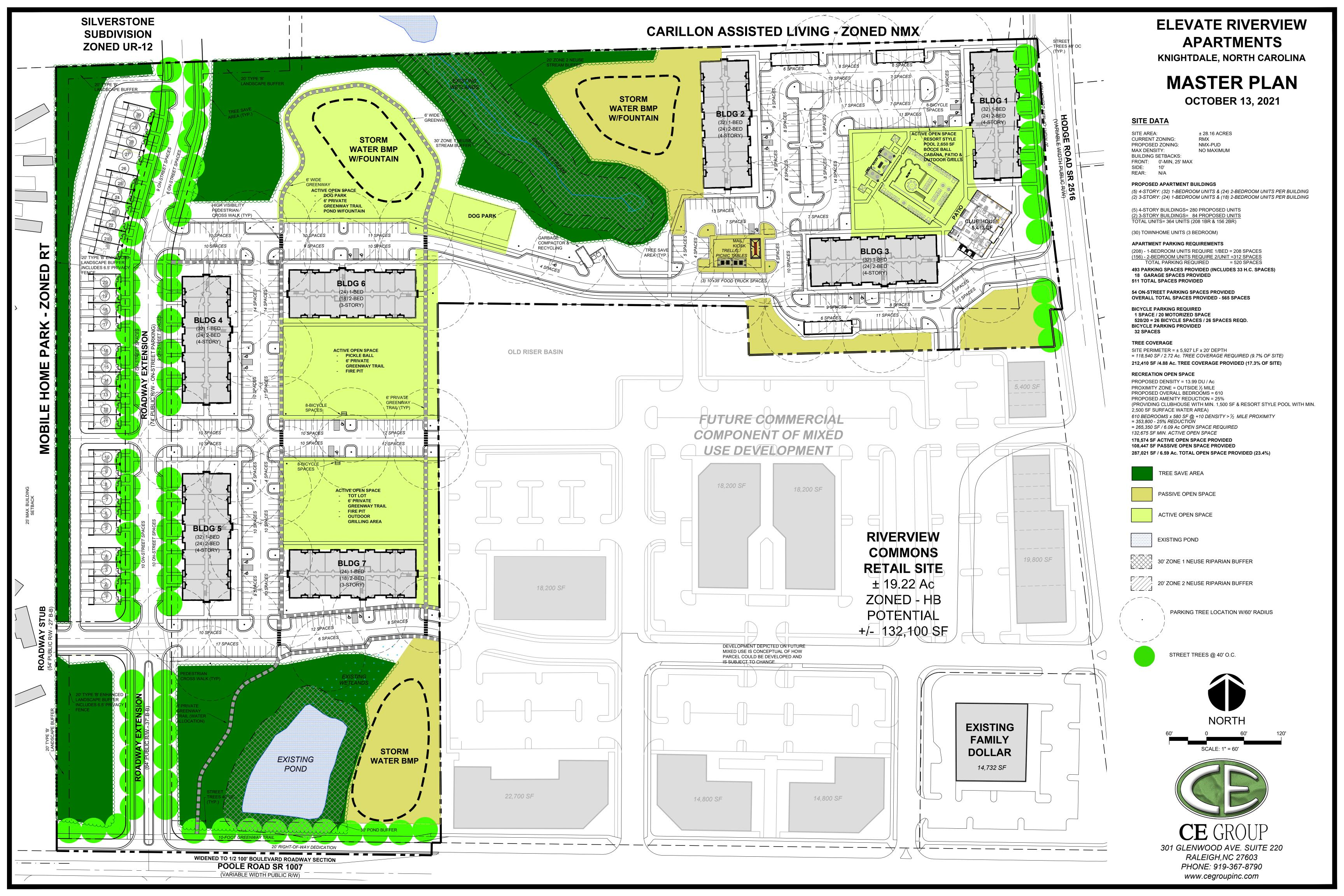


20' ZONE 2 NEUSE RIPARIAN BUFFER

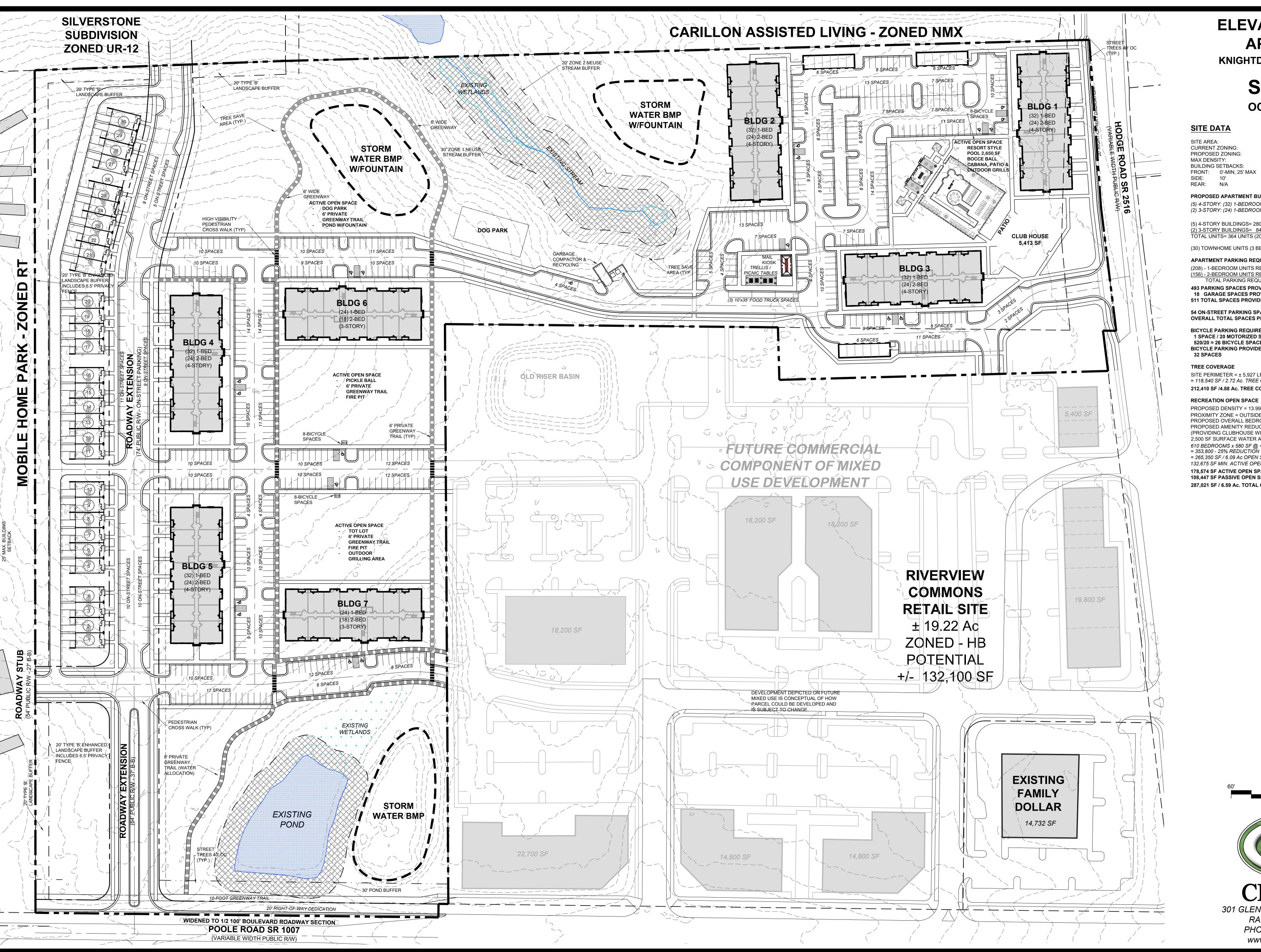




301 GLENWOOD AVE. SUITE 220 RALEIGH,NC 27603 PHONE: 919-367-8790 www.cegroupinc.com







ELEVATE RIVERVIEW APARTMENTS

KNIGHTDALE, NORTH CAROLINA

SITE PLAN

OCTOBER 13, 2021

SITE DATA

± 28.16 ACRES **CURRENT ZONING:** NMX-PUD PROPOSED ZONING: NO MAXIMUM BUILDING SETBACKS: FRONT: 0'-MIN, 25' MAX 10'

PROPOSED APARTMENT BUILDINGS

(5) 4-STORY: (32) 1-BEDROOM UNITS & (24) 2-BEDROOM UNITS PER BUILDING (2) 3-STORY: (24) 1-BEDROOM UNITS & (18) 2-BEDROOM UNITS PER BUILDING

(5) 4-STORY BUILDINGS= 280 PROPOSED UNITS (2) 3-STORY BUILDINGS= 84 PROPOSED UNITS TOTAL UNITS= 364 UNITS (208 1BR & 156 2BR)

(30) TOWNHOME UNITS (3 BEDROOM)

APARTMENT PARKING REQUIREMENTS

(208) - 1-BEDROOM UNITS REQUIRE 1/BED = 208 SPACES (156) - 2-BEDROOM UNITS REQUIRE 2/UNIT =312 SPACES
TOTAL PARKING REQUIRED = 520 SPACES

493 PARKING SPACES PROVIDED (INCLUDES 33 H.C. SPACES) 18 GARAGE SPACES PROVIDED

511 TOTAL SPACES PROVIDED

54 ON-STREET PARKING SPACES PROVIDED OVERALL TOTAL SPACES PROVIDED - 565 SPACES

BICYCLE PARKING REQUIRED 1 SPACE / 20 MOTORIZED SPACE

520/20 = 26 BICYCLE SPACES / 26 SPACES REQD. **BICYCLE PARKING PROVIDED**

TREE COVERAGE

SITE PERIMETER = ± 5,927 LF x 20' DEPTH

= 118,540 SF / 2.72 Ac. TREE COVERAGE REQUIRED (9.7% OF SITE) 212,410 SF /4.88 Ac. TREE COVERAGE PROVIDED (17.3% OF SITE)

PROPOSED DENSITY = 13.99 DU / Ac PROXIMITY ZONE = OUTSIDE ½ MILE PROPOSED OVERALL BEDROOMS = 610 PROPOSED AMENITY REDUCTION = 25%

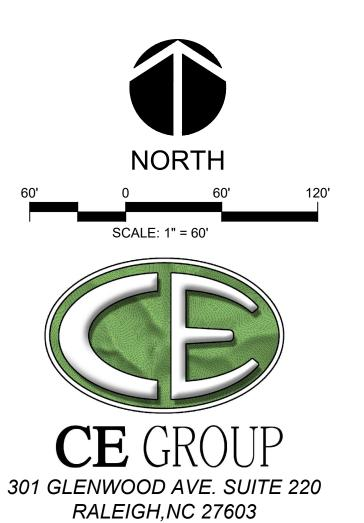
(PROVIDING CLUBHOUSE WITH MIN. 1,500 SF & RESORT STYLE POOL WITH MIN. 2,500 SF SURFACE WATER AREA) 610 BEDROOMS x 580 SF @ +10 DENSITY > $\frac{1}{2}$ MILE PROXIMITY

= 353,800 - 25% REDUCTION = 265,350 SF / 6.09 Ac OPEN SPACE REQUIRED

132,675 SF MIN. ACTIVE OPEN SPACE 178,574 SF ACTIVE OPEN SPACE PROVIDED

108,447 SF PASSIVE OPEN SPACE PROVIDED

287,021 SF / 6.59 Ac. TOTAL OPEN SPACE PROVIDED (23.4%)



PHONE: 919-367-8790 www.cegroupinc.com

AT RIVERVIEW COMMONS PLANNED UNIT DEVELOPMENT OVERVIEW



VISION FOR RIVERVIEW COMMONS

Location and History

Riverview Commons occupies the corner of Poole and Hodge Roads on the southeast outskirts of Knightdale. The property consists of three parcels. The corner tract of 1.93 acres is currently occupied by a Family Dollar. The Family Dollar lot is surrounded by a larger tract, approximately 19 acres, which is zoned HB (the "Commercial Site"). The Commercial Site, in turn, is surrounded by an L-shaped tract of approximately 27 acres, currently zoned RMX (the "Residential Site").

These tracts were first identified for development in the 2000s. The original developer planned a Food Lion-anchored strip center on the Commercial Site, with outparcels on Poole and Hodge, to be surrounded by apartments or other residences on the Residential Site. It seems that this plan was torpedoed by the Great Recession in 2008. The only part ever built is the building now holding a Family Dollar, which was originally intended to be a Walgreen's or other pharmacy to complement the Food Lion.

The Commercial Site and Residential Site were stripped of trees and partially graded, but then left vacant for the past decade or more. The sites are currently mostly covered with young scrub pine trees and brush, and are used for illegal trash dumping.

New Growth

The area around Riverview Commons is seeing rapid development. Just to the north, the Silverstone subdivision has begun construction, and when completed will include 276 single family homes and 103 townhomes. Directly east of Silverstone is Stone River, to include another 401 single family homes and 102 townhomes. The Eastgate 540 industrial development is nearing full buildout just up Hodge Road, creating many well-paying jobs in the immediate area. The completion of 540 is on the horizon, which will create a large interchange on Poole Road less than ½ mile from Riverview Commons. Just to the south of Poole Road, we understand that another large single-family subdivision is in the works.

It is time for the Riverview Commons site to be resurrected and put to productive use for the Town of Knightdale.

New Mixed-Use Activity Center in Two Phases

The KnightdaleNext 2035 Comprehensive Plan envisions an Activity Center in this area to serve as a gateway to Knightdale from the future 540 interchange. Riverview Commons is uniquely suited to be that gateway.

Signature Property Group builds and owns luxury apartment communities in all three major North Carolina metropolitan areas. We have identified the Riverview Commons Residential Site as an ideal location for our next community, tentatively branded "Elevate Riverview". Elevate Riverview will consist of 364 attractive apartment homes and 30 townhomes, all with luxurious touches and plenty of amenities so that residents can live, work, play, and entertain without driving away from the community. The community will be configured to mimic traditional city blocks, with sophisticated, brick façade street fronting buildings surrounding active open spaces.

The owners of the Commercial Site are actively marketing the property and seeking a qualified developer to complete the buildout of this activity center. The Commercial Site is already zoned HB, and is ideal for a mix of retail and commercial uses. The construction of Silverstone, Elevate Riverview, and the other nearby residential developments will make the Commercial Site very attractive to developers and high-quality anchor tenants.

Our design for the Residential Site has been carefully constructed to maximize interaction with the Commercial Site. The two sites will be integrated closely together with sidewalks, greenway access for pedestrians and bicycles, and multiple convenient automobile connections. Elevate Riverview residents will enjoy a walkable community that is open to the surrounding single-family neighborhoods, creating a positive feedback loop to drive property values and business success for the entire area.

When complete, the Residential Site and Commercial Site will constitute a fantastic new mixed use activity center to serve as a new gateway to Knightdale.

DEVELOPMENT DETAILS

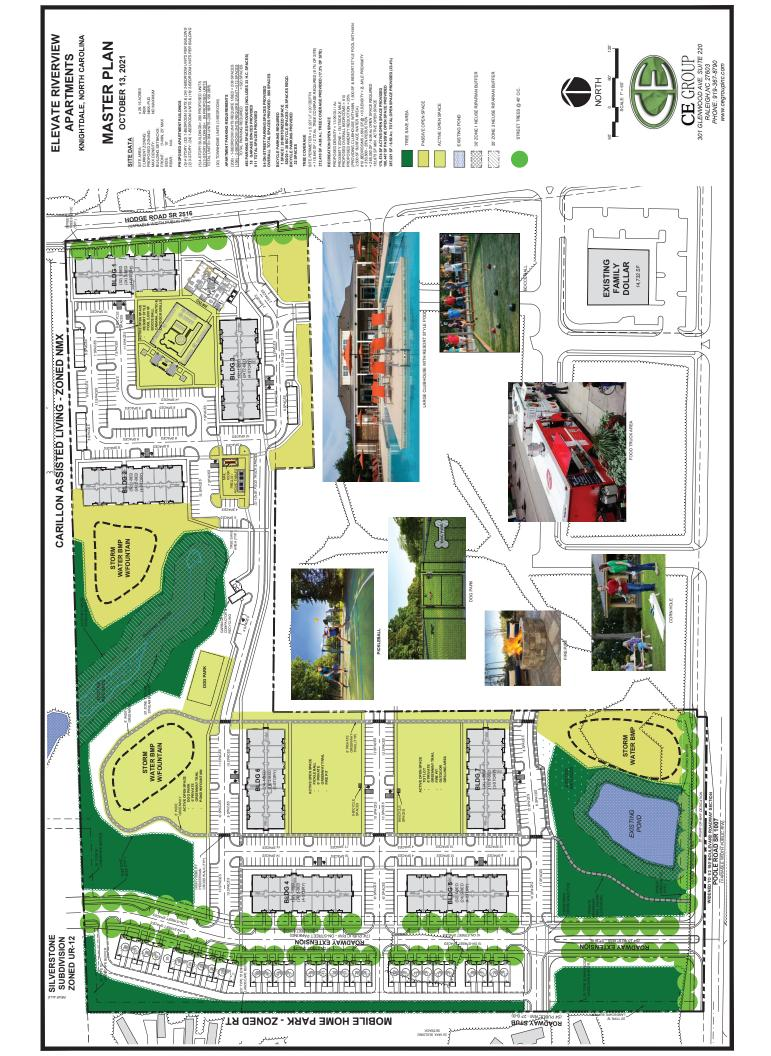
Signature has constructed many new apartment communities around North Carolina, adapting our style to meet changing markets and local aesthetics. The KnightdaleNext 2035 Comprehensive Plan envisions activity centers that create a sense of place and are uniquely Knightdale. We plan to bring our best ideas from recent years to create just such a community.

Elevate Riverview will be a hub of activity for residents and visitors. Our 364 well-appointed apartment homes will be built in urban-style 4 story, elevator served buildings and 3 story walkups. In keeping with the newly adopted Knightdale Uniform Development Ordinance, all buildings will all have internal unit entrances, flat roof architecture, articulated brick facades, and plentiful balconies and porches for our residents to enjoy.

On the western boundary of the Residential Site, we will build 30 townhomes. This will increase the variety of housing available in the area and provide a transition to the Silverstone neighborhood to the north. The townhomes will be 2-story, 3-bedroom units with rear-access garages and gracious front porches opening to the new connector street. These townhomes will be held for rental as part of Elevate Riverview, and residents of the townhomes will have full access to all Elevate Riverview amenities.

We have created an internal street layout reminiscent of a grid-style downtown. Each of our buildings will front on an internal street or external public road, and many units will have direct walkouts to on-street parking. The buildings surround attractive open spaces with many amenities for residents and visitors to enjoy.

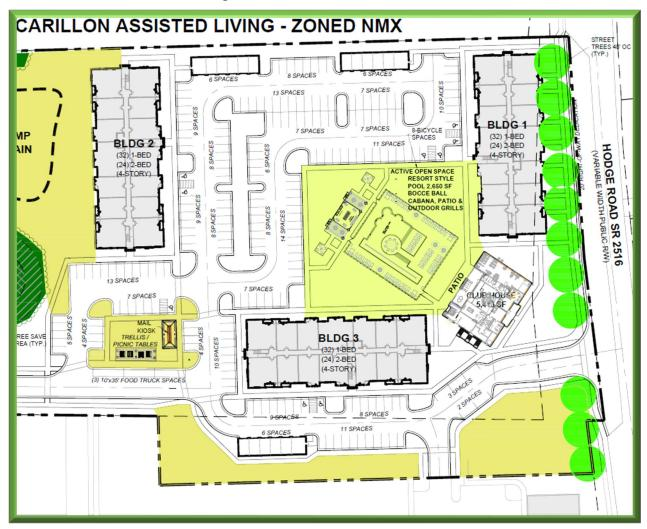
This street grid, accompanied by sidewalks and greenways, will connect seamlessly to the Commercial Site. The overall Riverview Commons site will be a complete mixed-use development when fully built out.



Amenities and Open Space

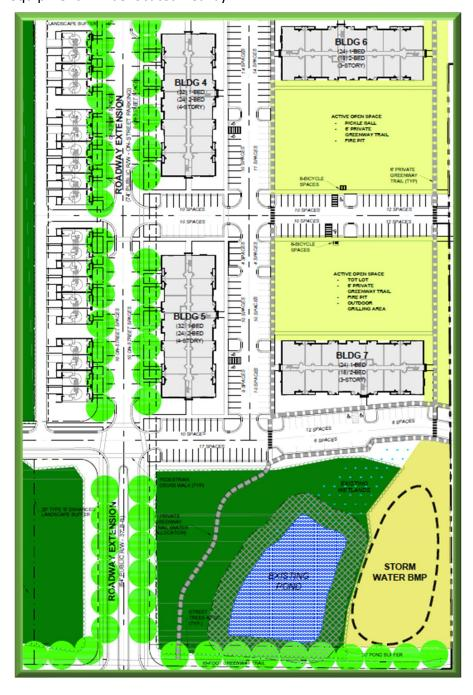
All Signature communities are built with open space and amenities designed to delight our residents and their guests, and Elevate Riverview will take our amenity package to the next level. On the Hodge Road side of the community, our main entrance will welcome residents to our spacious clubhouse. The clubhouse will include a gourmet coffee bar, pool table and gathering areas for entertaining and a fully-equipped 24-hour fitness center. We have recently redesigned our clubhouses to include private workspaces for residents who need to work remotely but want a change of scenery from working in their apartments.

In an open courtyard behind the clubhouse, residents and their guests will enjoy a 2,500 square foot resort style pool with a central lounging island. The pool area will incorporate an outdoor kitchen and entertaining area with active amenities such as a bocce ball court.



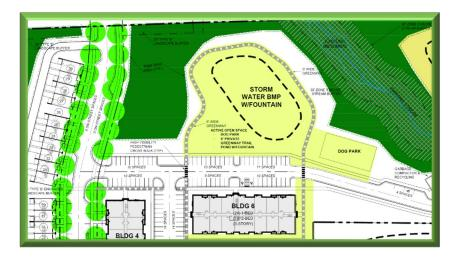
The clubhouse and pool area will be tightly integrated with two 4-story apartment buildings, and the entire assemblage will be visible from Hodge Road. This will present a unique, coordinated façade of sophisticated buildings to drivers arriving to Knightdale from the future 540 interchange.

On the western, Poole Road side of the property, we have designed a central park feel with expansive active open spaces framed by four distinguished buildings. This large commons area will include amenities such as a playground and pickle ball court. A dog park with agility equipment will be located nearby.



The new connector street will be fronted by stately buildings on both Each sides. townhome and each ground floor apartment unit will have a front porch with a direct sidewalk connection to on-street parking. This will create an active, urban engaging streetscape.

From the connector street, pedestrians, bicyclists, and motorist will be able to access the Commercial Site via drive aisles and sidewalks, without having to travel on Poole Road.

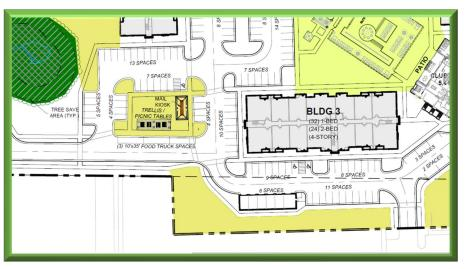


A greenway, more than ½ mile in length, will run throughout the western side of the property. This greenway will enable residents and guests to enjoy views of the existing natural pond and woods.

The greenway will also incorporate our stormwater

ponds, which will be attractively landscaped and provided with fountains.

To help jumpstart the development of Riverview Commons as an activity center, we have designed a food truck court near the clubhouse and adjacent to the Commercial Site. Elevate Riverview will host local food truck businesses in regular



events that are open to the public, which will help draw attention to this area and give it a reputation not only as a great place to live, but for dining and entertainment as well.

Please see the attached Appendix 1 for conceptual floor plans and elevations of our apartment buildings, townhomes, and clubhouse.

KNIGHTDALENEXT 2035 COMPREHENSIVE PLAN

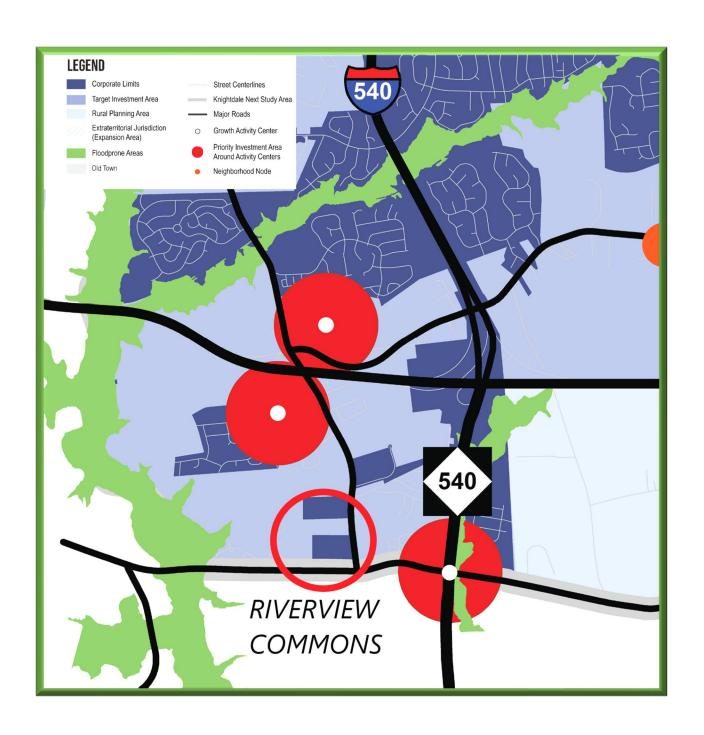
Elevate Riverview, and Riverview Commons as a whole, will support and advance the guiding principles of the KnightdaleNext 2035 Comprehensive Plan.

- Unique Activity Centers: Elevate Riverview is the foundation of a unique activity center and gateway at the future 540 interchange. Signature's unique architectural and community plan hearkens back to urban architecture of the early 20th century, such as that found in Old Town Knightdale, but updates it for the demands of a growing, dynamic 21st century town. Elevate Riverview will create a place that is "uniquely Knightdale."
- Natural environment: Our plan for interconnected green spaces and conservation
 of existing ponds and woods will provide healthy habitat for birds and small
 animals, while also enabling residents to enjoy the outdoors.
- Redevelopment of vacant and underutilized land: This property was originally planned and rough graded in the 2000s, and since has been allowed to lie vacant, grow scrub pine, and become a site for illegal dumping. Bringing Riverview Commons back to life will greatly improve the corner of Poole and Hodge.
- Compact development: As envisioned by the Comprehensive Plan, Riverview Commons will be the activity center at the future intersection of 540 and Poole Road. Furthermore, our design features higher density 4 story buildings, which will maximize open space and natural amenities for residents and their guests.
- Great neighborhoods and expanded home choices: Elevate Riverview will provide
 the only apartment rental option in southwest Knightdale. The surrounding area
 is being rapidly developed with single-family homes. Elevate Riverview will
 provide options for young professionals moving to Knightdale for the growing
 employment opportunities in the nearby Eastgate 540 industrial complex.

The location of Elevate Riverview and Riverview Commons aligns with the Growth Framework for Knightdale as the priority investment area and Gateway Entrance for the future 540 interchange area. It also aligns with the Growth and Conservation Map, which identifies this site as a mixed use center. The surrounding areas are designated "mixed density." Elevate Riverview will contribute to that desired mix of housing types and densities.

The KnightdaleNext 2035 Comprehensive plan also emphasizes trails, greenways, and connectivity. As noted above, Elevate Riverview will include a lengthy greenway system and thoughtfully planned connections to the Commercial Site enabling pedestrian, bicycle, and automobile connectivity. We will also construct a portion of the collector street planned for this area, opening up a connection from the Silverstone subdivision to Poole Road.

GROWTH FRAMEWORK MAP ALIGNMENT



GROWTH FRAMEWORK MAP FUTURE 540 OVERLAY



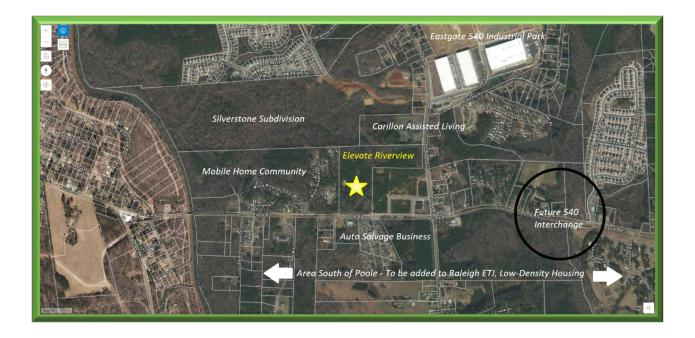
UNIFIED DEVELOPMENT ORDINANCE REZONING

Elevate Riverview will be developed as a Planned Unit Development Overlay District. The base zoning is RMX, which we propose changing to NMX. A Planned Unit Development Overlay District (PUD) encourages creativity and innovation and flexibility from underlying zoning. Elevate Riverview will provide substantial tangible benefits to the Town justifying PUD rezoning, including exceptional amenities, conservation and enhancement of natural resources, and the creation of the first phase of the planned Activity Center for the future 540 interchange area. Elevate Riverview will meet or exceed the Standards of Review and required findings outlined in Section 11.2.F.3.g of the Unified Development Ordinance.

By granting PUD rezoning to Elevate Riverview, Knightdale will be furthering the goals and vision of the KnightdaleNext 2035 Comprehensive Plan, as outlined above. This site will fulfill the vision of developing a unique activity center close to the future 540 interchange.

The nature and character of this activity center should be complementary to its surroundings, now and in the future. Accordingly, in planning Elevate Riverview, we have considered the following:

- The Riverview Commons site is at the southeastern edge of Knightdale. The area to the south is in the Raleigh ETJ, and is being developed for single-family detached homes.
- The Carillon parcel to the north is a low-density design with a central, single-use building surrounded by grassy lawns. This development has low pedestrian connectivity to the Riverview Commons site and the current use of the site as an assisted living community limits its potential as a traffic source for Riverview Commons.
- North and west of Riverview Commons, and surrounding the assisted living site,
 Silverstone will develop 276 detached single family homes and 103 townhomes.
- Across the road from Silverstone, the Eastgate 540 industrial site is rapidly growing and adding jobs to Knightdale.
- A mobile home community occupies the land directly to the west of Riverview Commons, and the land directly south is occupied by Jackson Auto Salvage and U Pull It of Raleigh.
- Development directly to the east of Riverview Commons, across Poole Road, will be limited by the impending construction of 540 and the Poole Road interchange, The 540 right of way and interchange will impact most of the available land on that side of Poole Road.



The prevailing and planned development pattern is low density residential and light industrial. Riverview Commons will serve as a higher-density activity center, serving the surrounding lower-density areas, in alignment with the Comprehensive Plan.

In order to align Elevate Riverview with its location on the outer edge of Knightdale, and with the surrounding low-density development, the community will not include retail or commercial uses on the ground floor of the apartment buildings as suggested by Section 5.2 of the UDO. We request a site development allowance in this regard.

In lieu of providing ground floor commercial spaces, Elevate Riverview will create a lively and unique streetscape along the new connector road and internal drives by providing all ground-floor units with front porches and direct access to sidewalks, greenways, and on-street parking where available. The design of Elevate Riverview, as outlined under the Site Details section, strongly supports the modification standards of the UDO regarding place making, integrated design, common open space, landscape conservation, and other factors.

Development Plan

Riverview Commons will be developed in two phases. The current applicant, Signature Property Group, seeks to develop the first phase with the Elevate Riverview apartment community. Elevate Riverview will bring 364 high quality apartment homes to Southwest Knightdale, a housing option that does not exist at all in this area of the town. The community will also include 30 townhomes, which will serve to additionally increase housing options and provide a transition to the Silverstone development to the north.

Architectural Style

Elevate Riverview's architectural style will be "uniquely Knightdale"! In designing the look and feel of our buildings, we were inspired by some of the 1920's-1930's era urban architecture that survives in Old Town Knightdale, updated for a thriving, dynamic 21st century community. Predominately brick facades call to mind stately downtown streetscapes. By organizing the buildings into a city block style arrangement, with direct access to streets and sidewalks from ground floor porches, we will create a lively streetscape.



These buildings will surround engaging and attractive common areas. On the Hodge Road side of the development, our clubhouse will serve as a cornerstone and focal point for the entrance to the development. In the courtyard behind the clubhouse will be a large, resort-style pool, outdoor kitchen and dining areas, and other activity areas for residents and their guests.

Our clubhouse has been newly redesigned to reflect the evolving needs of apartment dwellers. In addition to the traditional lounge and leasing office uses, we have added quiet, private workspaces for residents who need to work remotely. We are also providing a gourmet coffee bar so residents can get their morning coffee before heading to work, and a bar area that residents can use to entertain their guests. The clubhouse also incorporates a pet spa, package room, and maintenance facilities.

On the Poole Road side of the development, a large commons area will include playgrounds, pickleball courts, and other active uses. It will also encompass a greenway over ½ mile in length winding from Poole Road. It will connect the entire development to Poole Road, and to a picturesque natural pond and wetland area that will be conserved and enhanced.

The many amenities and programs that Elevate Riverview will provide for its residents will encourage them to work, play, and dine on the property instead of driving elsewhere for their needs. Although not a full-service grocery store, the Family Dollar at the corner of Poole and Hodge puts basic grocery and other shopping needs within easy walking or biking distance for our residents.

Other Development Plan Allowances

We note that UDO Section 6.7 requires a "front entrance" for apartment buildings onto a public street. In lieu of a "front entrance", all of our ground floor units on the street side will have a front porch with direct access to sidewalks and on-street parking. This will create a lively streetscape and encourage pedestrian activity. The arrangement also aligns with the façade articulation standard requiring that usable front porches occupy 30% of the façade. Please note that each unit will also have an internal entrance in accordance with UDO Section 6.7.

We also noted a conflict between the 10-foot minimum setback requirement of Section 6.7 and the tree planting requirement of Section 7.4 L. It is not practicable to have a 5-foot planting strip occupied by canopy trees in front of an apartment building that is only 10 feet from the street, along with a 6-foot sidewalk. In preparing our site plan, therefore, we have opted to set our buildings approximately 20 feet from the street, which provides room for the required sidewalks and street trees. We will seek staff feedback during the construction drawing phase to find ways to maximize the attractiveness of the development and the health of the street trees, within the intent of the UDO.

Water Allocation

Elevate Riverview qualifies for water allocation under the Knightdale Water Allocation ordinance. The calculation of water allocation points is attached as Appendix 2.

Transportation Improvements

Davenport has prepared and submitted to the Town a Transportation Impact Analysis for Elevate Riverview, dated October 15, 2021. A copy of this TIA is included with this submission. As recommended by the TIA, we will construct the following improvements to Poole and Hodge Roads:

- Hodge Road access: new southbound right turn lane with 100 feet of storage, new northbound left turn lane with 100 feet of storage. This will complete Hodge Road to its designed width, and eliminate the strange narrowing that currently appears just in front of the Elevate Riverview site.
- Poole Road access: new eastbound left turn lane with 100 feet of storage, new westbound right turn lane with 100 feet of storage.

In addition, we will construct the connector street between the Silverstone development to the north and Poole Road, through the western side of Elevate Riverview.

CONCLUSION

Elevate Riverview is the first phase of the overall Riverview Commons mixed-use development. The retail and commercial site is being actively marketed for development. The ongoing development of housing in the area, including the 394 total housing units to be added by Elevate Riverview, will encourage retail and commercial developers to develop the remaining land. When fully developed, Riverview Commons will be a live-work-play-shop mixed-use activity center.

The Elevate Riverview phase will create a lively, urbanized area where residents can live, play, work, and entertain. The community will attract new residents and new investment to Southwest Knightdale. Approval of PUD rezoning for Elevate Riverview will further the objectives of the UDO and enable the development of the overall Riverview Commons site in support of the KnightdaleNext 2035 Comprehensive Plan.

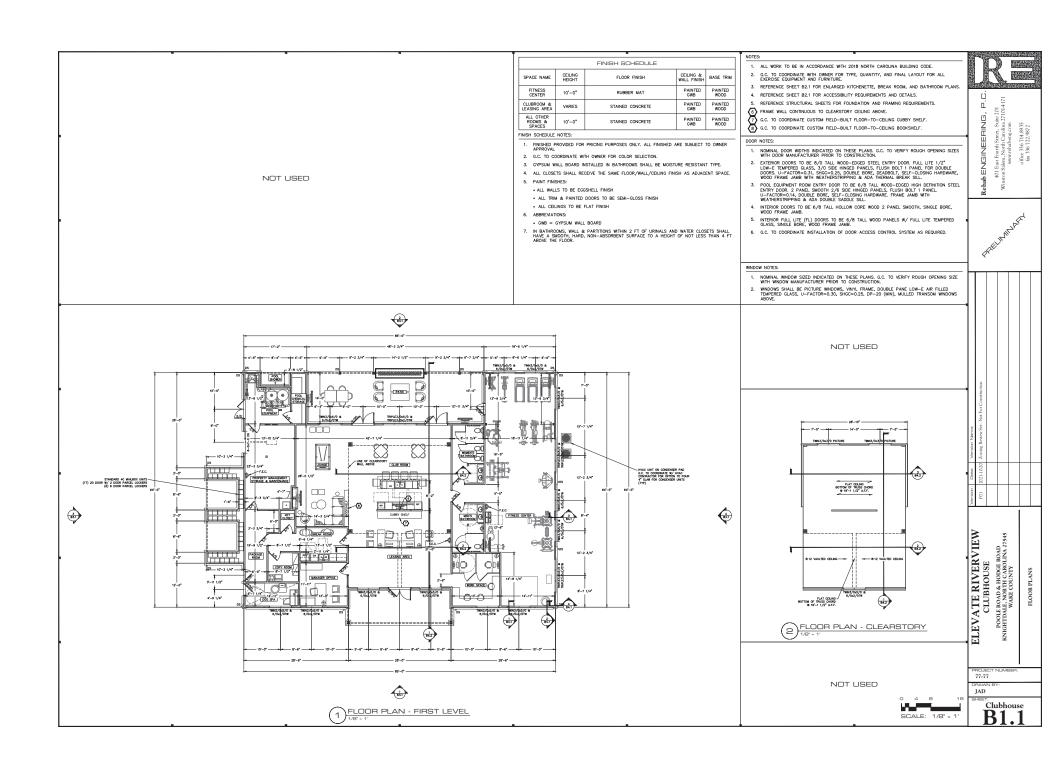
APPENDIX 1

CONCEPTUAL FLOOR PLANS AND ELEVATIONS

- 1. Clubhouse Front Elevation
- 2. Clubhouse Floorplan
- 3. Four-story Apartment Building Street Elevation
- 4. Four-story Apartment Building Floorplan (1st Story)
- 5. Townhome Front Elevation
- 6. Townhome Floorplan

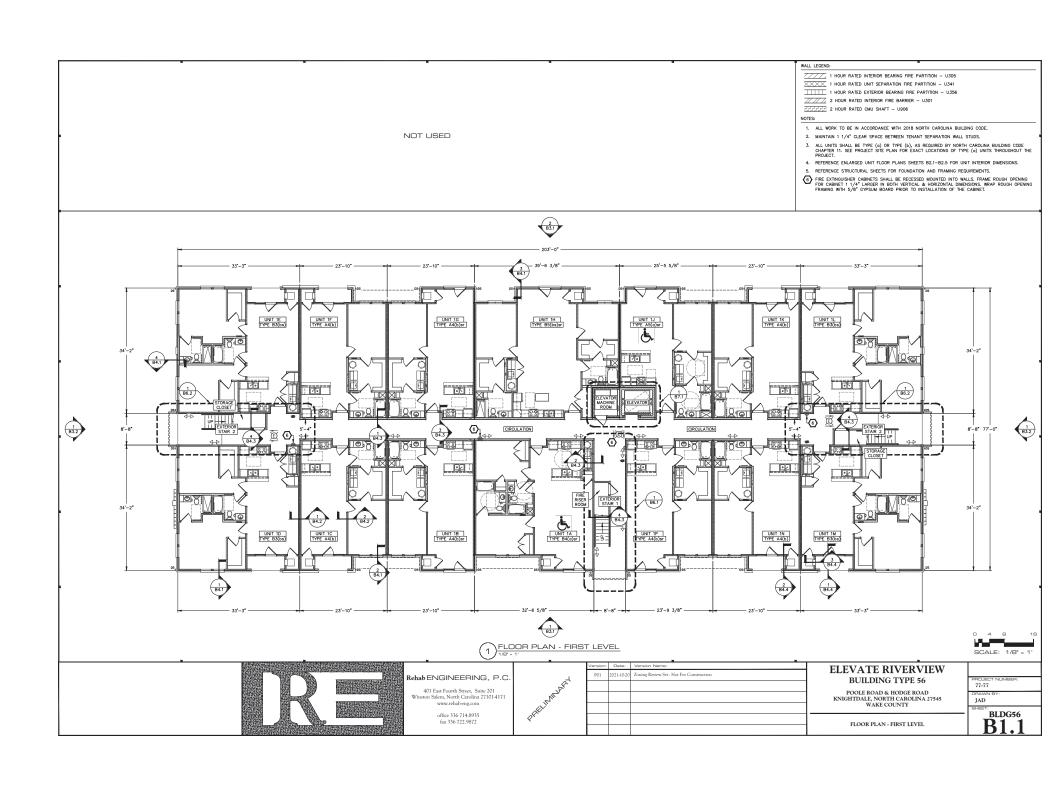


CLUBHOUSE FRONT ELEVATION
NEW CONCEPT FOR RIVERVIEW, KNIGHTDALE
WITH PARAPET WALL
REVISED 8-5-2021





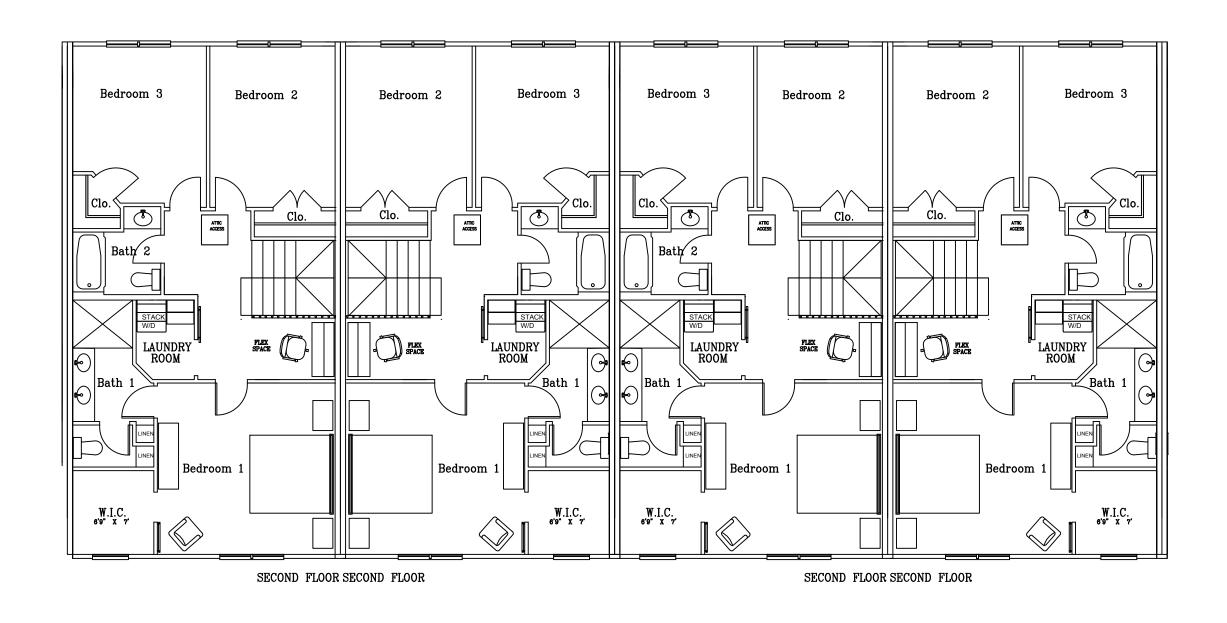
2 STREET ELEVATION— BUILDING TYPE 56
ELEVATION CHANGE OPTIONS

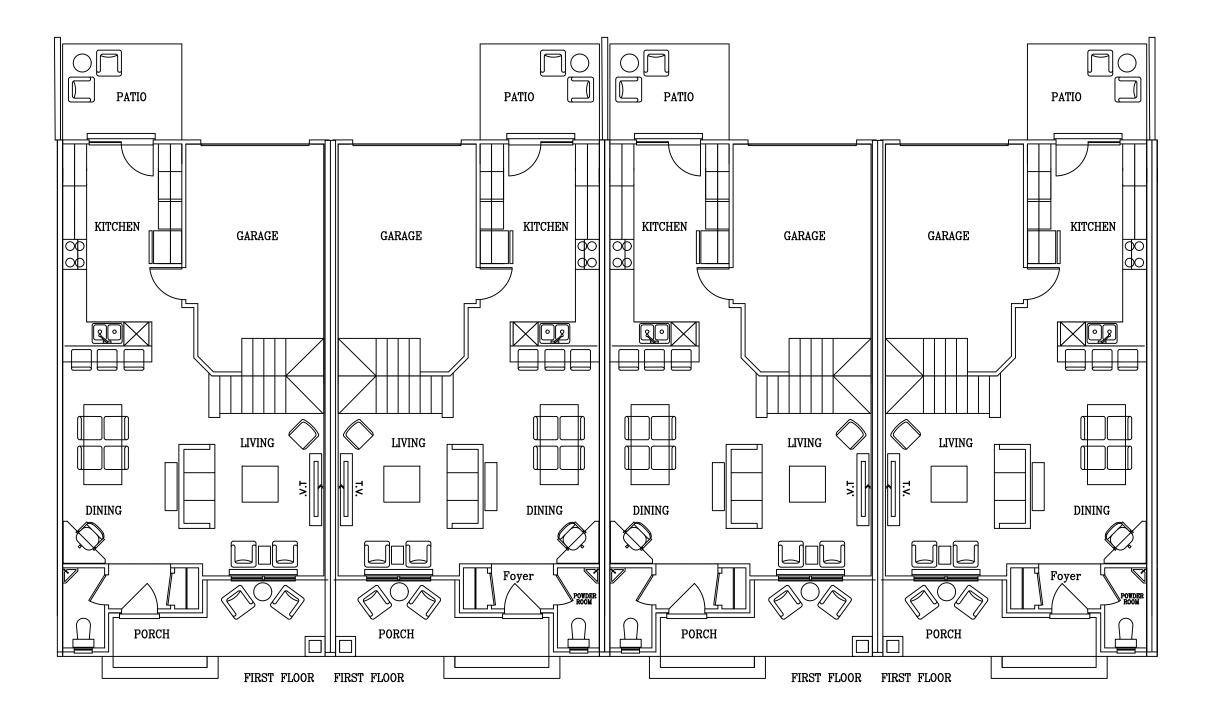


ELEVATE RIVERVIEW APTS. KNIGHTDALE, N.C. TOWNHOME FINISHES

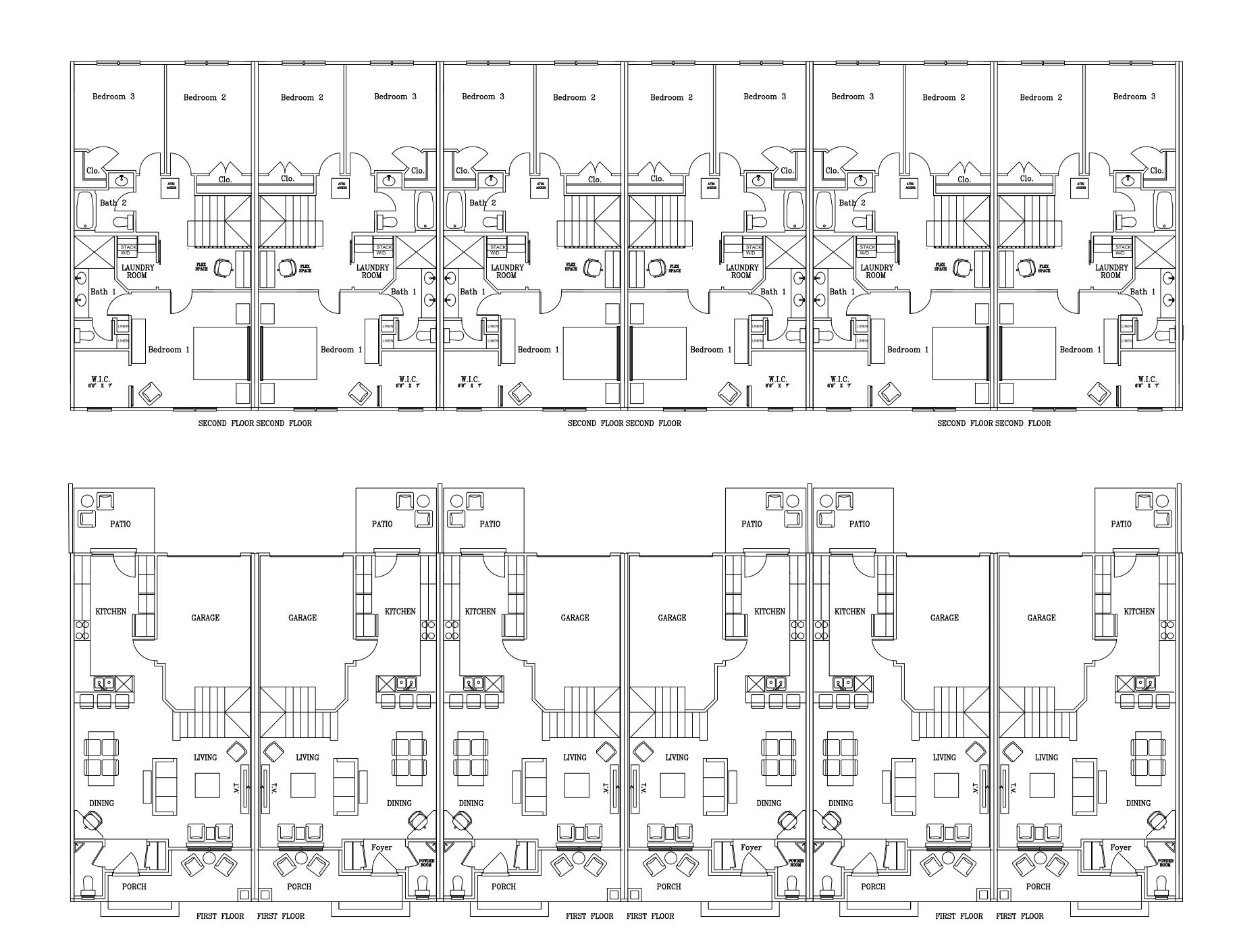


FRONT ELEVATION FOUR UNIT BUILDING





RIVERVIEW TOWN HOME LAYOUT #1



APPENDIX 2

WATER ALLOCATION CALCULATION

Please note that the townhomes will not be subdivided lots, and will be held for rent as part of the apartment development. Accordingly, this calculation includes both the apartments and townhomes.

Base Points

Multifamily Residential & Condo Units	20
Bonus Points	
Section 2A – Conservation of Natural Habitat 4.88 total; 2.27 required by UDO – excess >2	2
Section 2B – 2 Stormwater fountains	8
Section 2B – On-street public parking >4 stalls	4
Section 2C –Residential architectural standards	15
Section 4A – Private Greenway >2000 linear feet	2
Section 4B – Resort Style Pool	2
Section 4C – Outdoor Deck/Patio >2000 square feet	2
Section 4E – Clubhouse, >3500 square feet, no kitchen	8
Section 4F – Tennis courts (Pickleball)	5
Section 4F – IPEMA Certified Playground Equipment	4
Total Points:	69