COLCHESTER DRIVE

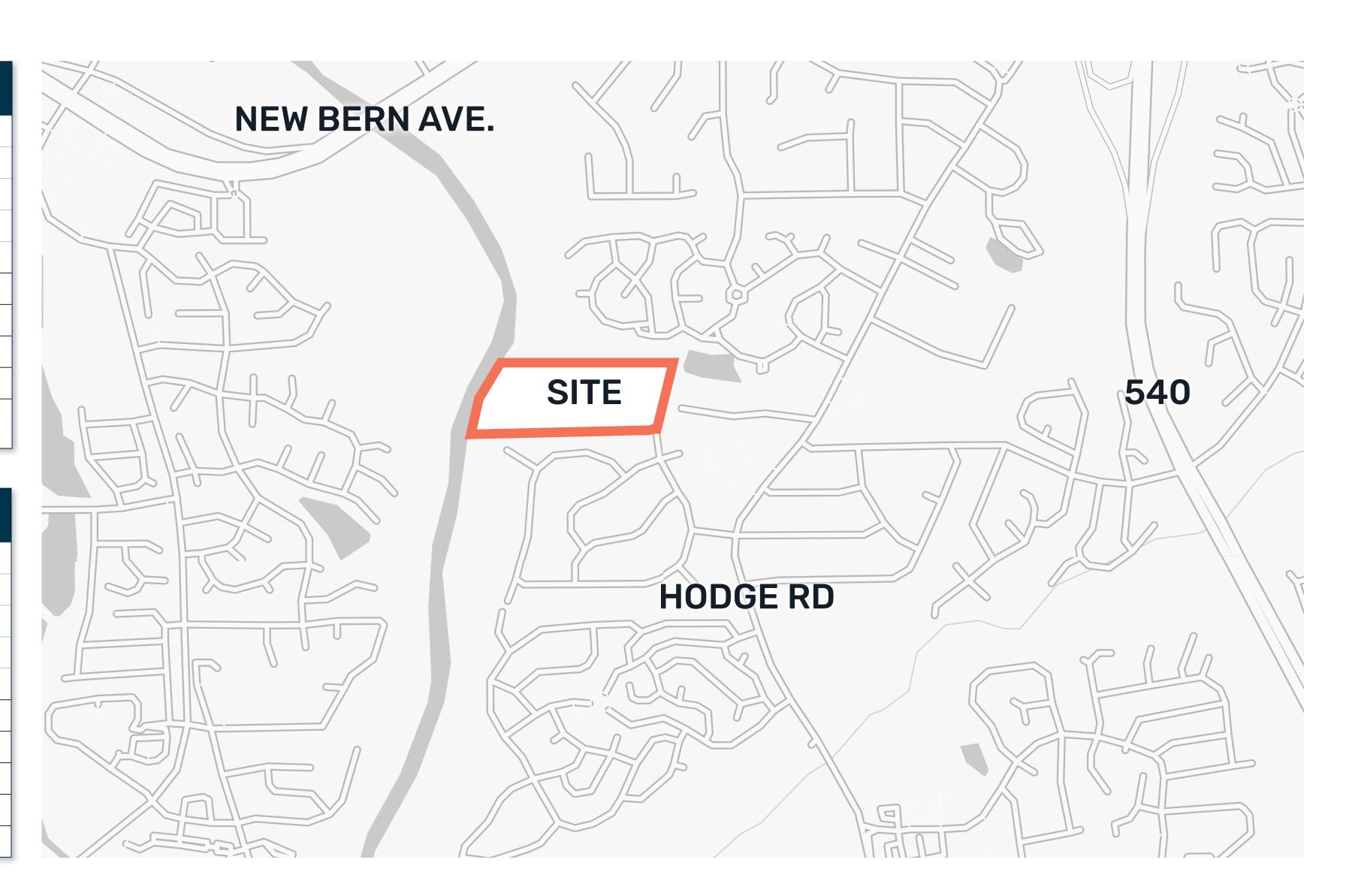
PLANNED UNIT DEVELOPMENT > ENVIRONMENTAL SURVEY + CONCEPT MASTER PLAN

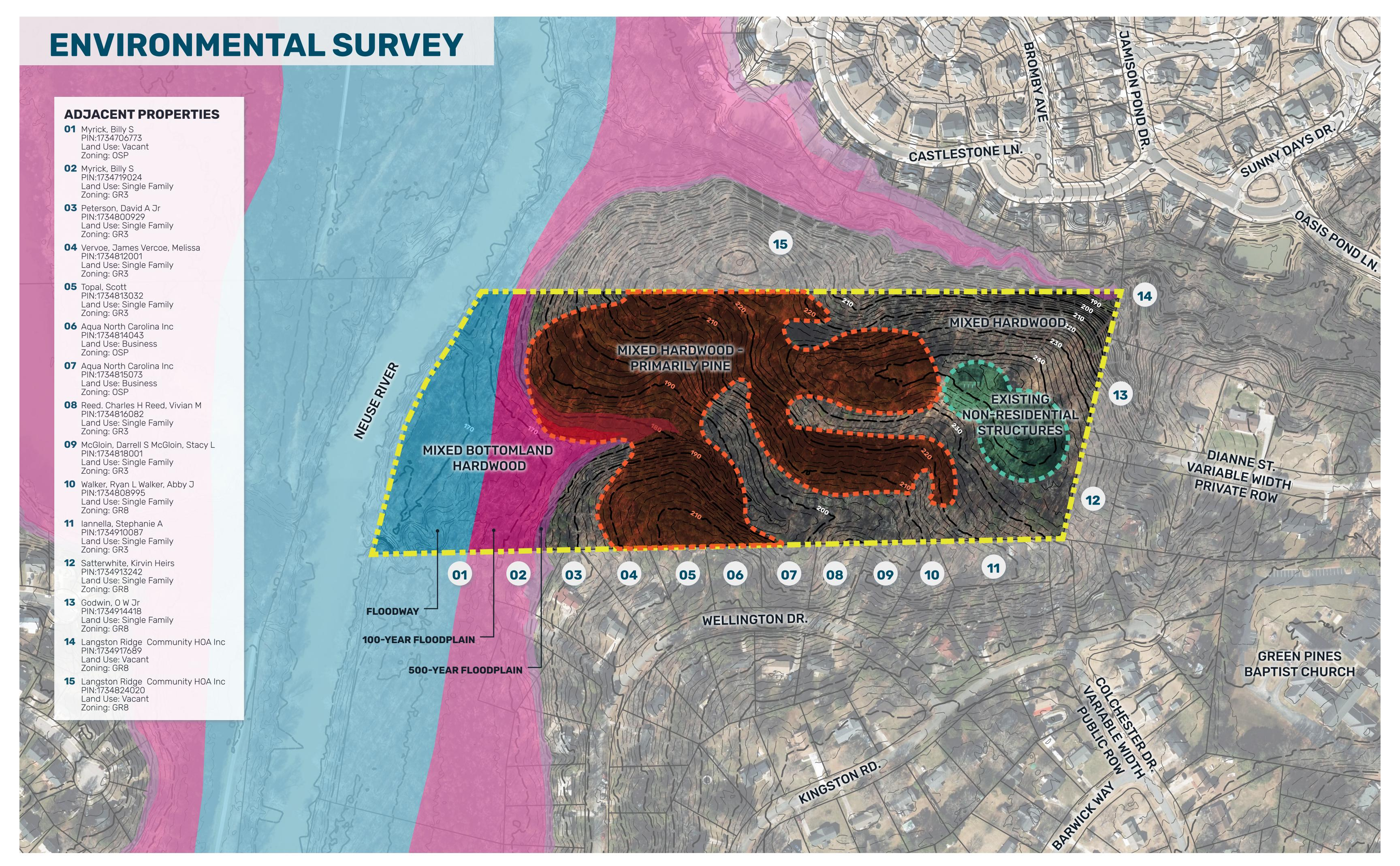
SITE DATA TABLE	
Total Site Area	24.5 ACRES
Knightdale Zoning	Rural Transition
Proposed Zoning	GR3 - PUD (with Townhomes added as use)
Existing Land Use	Vacant
Proposed Land Uses	SFD, Townhomes
Watershed Classification	Lower Neuse River
Proposed Units	57 (+/- 2.3 DUA)
Single Family	25
Townhomes	32 Units
Property Owner 1	Jane and Charles Knox (PIN #1734813452 + #1734912203)

OPEN SPACE + TREE SAVE + CONNECTIVITY		
Total Open Space Required	2 acres	
Total Open Space Provided	13.33 acres	
Passive Open Space Required	1 acres (1/2 of total)	
Passive Open Space Provided	10.15 acres	
Active Open Space Required	1 acres (1/2 of total)	
Active Open Space Provided	1.58 acres	
Tree Save Required	2.14 acres	
Tree Save Provided	11.12 acres	
Connectivity Required	1.4	
Connectivity Provided	1.33 (4 links/3 nodes)	


WATER ALLOCATION POINTS	
Proposed Points	50 Points (15 Base Points + 35 Bonus Points)
Architectural Design Standards	15 Points
Fountain in SCM	4 Points
On-Street Public Parking	4 Points
IPEMA Certified Playground	4 Points
Public Art	4 Points
Conservation of open space beyond requirement	4 points

DISTRIBUTION OF USES	
Total Acreage of Lots	6.32 acres
Distribution of Single Family Lots	74.5% (4.71 acres)
Distribution of Townhomes	25.5% (1.61 acres)

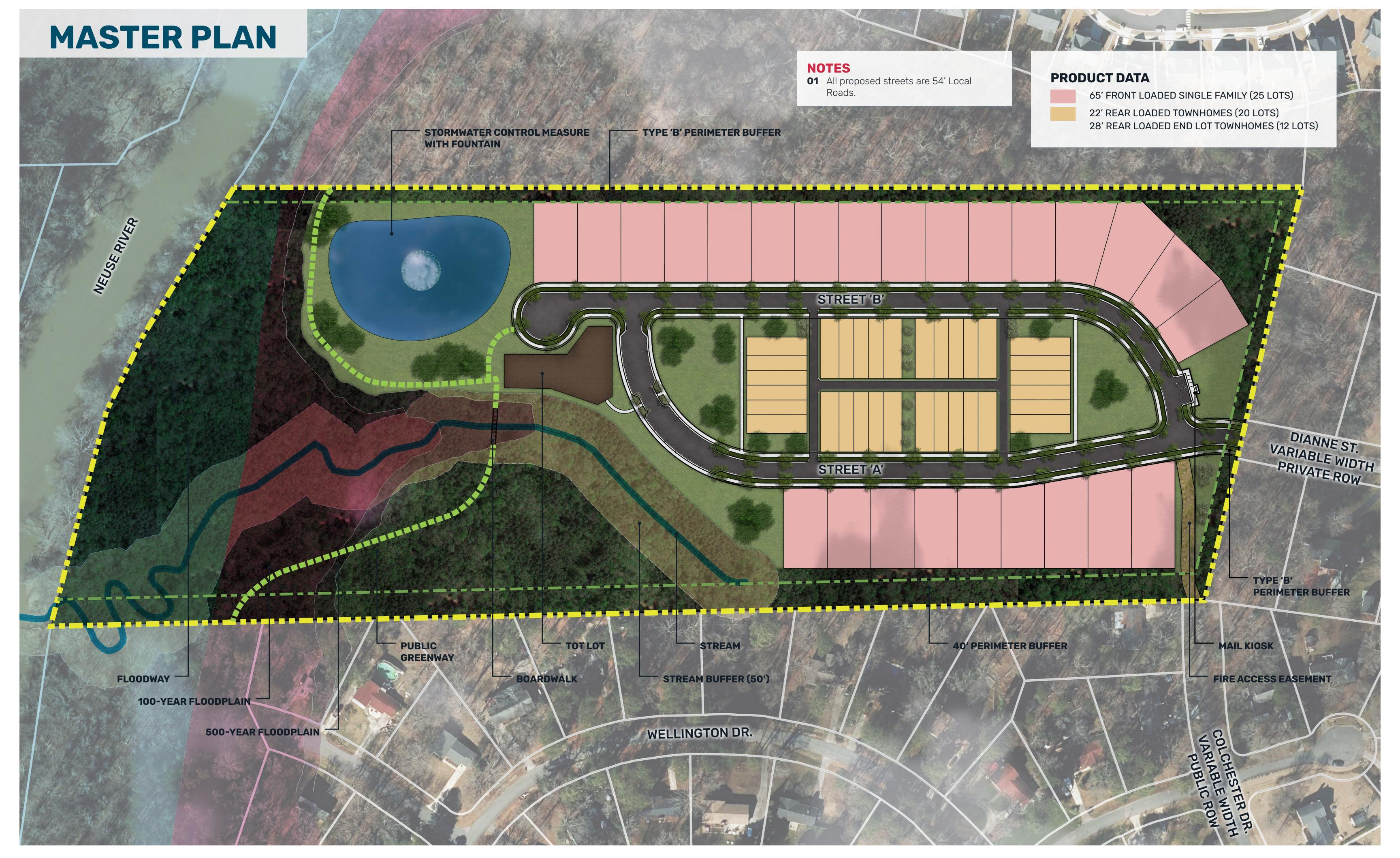








CDV21001







CDV21001